

PUBLIC WORKS DEPARTMENT

Roger Lee, Acting Director

CITY HALL 10300 TORRE AVENUE ~ CUPERTINO, CA 95014-3266 (408) 777-3354 ~ FAX (408) 777-3333 CUPERTINO.ORG

CIP FY 2020

Capital Improvement Program
Proposed FY 2020 Planned FY 2021-2024

PROPOSED PROJECTS






Table of Contents

| Introduction | i |
|--|-----------------|
| Capital Improvement Policy | viii |
| CAPITAL IMPROVEMENT PROGRAM FUNDING SUMMARY | 1 |
| Category 1 – New Projects | 4 |
| All Inclusive Playground | 5 |
| Library Expansion – "Perch" Option | 6 |
| McClellan Ranch Preserve Community Garden Improvements – Constr | |
| Quinlan Preschool Shade Structure | 8 |
| Regnart Road Improvements Phase 1: Sta 28+40 to 29+80 (Retaining Wal | 1)9 |
| Sports Center – Seismic Retrofit | 10 |
| Citywide Building Condition Assessment Implementation Phase 2 | 11 |
| Sports Center – Interior Upgrades | 12 |
| Creekside Park Improvements | 13 |
| Jollyman Park Improvements | 14 |
| Storm Drain Improvements Phase 1 (Pumpkin Dr & Cranberry Dr) | 15 |
| Regnart Road Improvements Phase 2: Sta 36+30 to 36+80 (Retaining Wal | 1) 16 |
| Category 2 – | 17 |
| Existing Projects – Multi-Year Funding | 17 |
| ADA Improvements | 18 |
| Street Light Installation – Annual Infill | 19 |
| Category 3 – | 20 |
| Existing Projects - Completely Funded | 20 |
| 2016 Bike Plan Implementation | 21 |
| Stevens Creek Boulevard Class IV Bikeway Installation Phase I | (Dev. Funded)22 |
| Blackberry Farm Entrance Road Improvements - Feasibility | 23 |
| Carmen Road Pedestrian/Bike Bridge Study | 24 |
| City Bridge Maintenance Repairs | |

| Citywide Parks and Recreation Master Plan and CEQA Analysis | 26 |
|--|------|
| Lawrence-Mitty Park | 27 |
| Lawrence-Mitty Park Master Plan | 28 |
| McClellan Road Sidewalk Improvements – Phase 2 | 29 |
| McClellan Rd. Sidewalk Installation – Rose Blossom Dr. to Hwy 85 Overcrossing. | 30 |
| McClellan Ranch West Parking Lot Improvement | 31 |
| Memorial Park Master Plan & Parking Study | 32 |
| Senior Center Repairs | 33 |
| Sidewalk Improvements – Orange & Byrne | 34 |
| Stevens Creek Blvd. and Bandley Dr. Signal Upgrades (Dev. Funded) | 35 |
| Stevens Creek Corridor Park Chain Master Plan – McClellan to Stevens Creek Blv | d 36 |
| Street Light Installation – Randy Ln. & Larry Wy | 37 |
| Street Light Replacement – Citywide (Labor Only) | 38 |
| Category 4 – | 39 |
| Projects with External Funding | 39 |
| Solar Electric Vehicle Chargers | 40 |
| Other Unfunded Projects | 41 |
| Aquatics Facility | 42 |
| Blackberry Farm Golf Course Renovation | 43 |
| Blackberry Farm – Play Area Improvements | 44 |
| Blackberry Farm – Splash Pad | 45 |
| Bubb Road Improvements | 46 |
| Carmen Road Pedestrian/Bike Bridge Design & Construction | 47 |
| Citywide Building Condition Assessment Implementation Phase 3 | 48 |
| Citywide Building Condition Assessment Implementation Phase 4 | 49 |
| Citywide Building Condition Assessment Implementation Phase 5 | 50 |
| Creek Infall/Outfall Restoration | 51 |
| De Anza Median Island Landscaping Phase II - Construction | 52 |
| Gymnasium Complex | 53 |
| Healing Garden – Design and Construction | 54 |

| ollyman Park Pathway Installation55 |
|---|
| Junipera Serra Trail – Basic Design of All Segments56 |
| Junipera Serra Trail Segment #3: Wolfe Rd. to Vallco Pkwy57 |
| Junipera Serra Trail Segment #2: De Anza Blvd to Wolfe Rd58 |
| Junipera Serra Trail Segment #1: Don Burnett Bridge to De Anza Blvd59 |
| Linda Vista Park Improvements60 |
| Linda Vista Trail (Land donation if we commit to construct)61 |
| Mary Avenue Protected Bikeways62 |
| Mary Avenue Trail and Greenbelt63 |
| McClellan Ranch – Barn Renovation64 |
| McClellan Ranch Preserve Stevens Creek Access65 |
| McClellan Road Bridge Replacement @ Stevens Creek66 |
| McClellan Rd. Bike Corridor Phase 2- Stelling Rd to Torre Ave Separated Bike Lane 67 |
| McClellan Rd. Bike Corridor Phase 3-Signal Intersection Improvements @ DeAnza/Pacifica68 |
| McClellan Rd. Bike Corridor Phase 4- Imperial to Byrne Separated Bike Lane69 |
| Memorial Park – Tennis Court Restroom Replacement70 |
| Memorial Park Phase 1 – Pond Removal71 |
| Memorial Park Phase 2 Improvements72 |
| Memorial Park Phase 3 Improvements73 |
| McClellan Ranch Preserve EEC Aquatic Habitat74 |
| New Neighborhood Parks75 |
| Performing Arts Center76 |
| Portal Park Improvements77 |
| Quinlan Front Office Upgrades78 |
| Quinlan HVAC Upgrades79 |
| Recreation Facilities Monument Signs80 |
| Regnart Creek Trail81 |
| Regnart Road Improvements Phase 3: Sta 23+35 to 23+50 (Culvert/Outfall Replacement) |
| |

| Regnart Road Improvements Phase 4: Sta 7+15 to 7+40 (Retaining Wall)83 |
|---|
| Regnart Road Improvements Phase 5: Sta 38+95 to 39+40 (Retaining Wall)84 |
| Regnart Road Improvements Phase 6: Various Locations (Uphill Side Retaining Wall) .85 |
| Retaining Wall Repair – Cordova Road86 |
| School Walk Audit Implementation87 |
| Senior Center Expansion88 |
| Service Center – Replacement Administration Building with EOC89 |
| Service Center Shed No. 3 Improvements90 |
| Sports Center HVAC Upgrades91 |
| Stevens Creek Bank Repair – South of SCB – Design & Construction92 |
| Stevens Creek Trail & Bridge over UPRR (De Anza Trail)93 |
| Stocklmeir Legacy Farm – Phase 1 Improvements94 |
| Stocklmeir House – New Sewer Lateral95 |
| Storm Drain Improvements Phase 2 (Pumpkin Dr: Bubb to November)96 |
| Storm Drain Improvements Phase 3 (Bubb Rd: Columbus to Monrovia St)97 |
| Storm Drain Improvements Phase 4 (McClellan Rd: Bubb Rd to September Dr)98 |
| Storm Drain Improvements Phase 5 (Bubb Rd: Monrovia St to Results Way)99 |
| Wilson Park Improvements100 |
| |





Honorable Mayor and members of the City Council:

Subject: Fiscal Year 2018/19 CIP Status Report and Proposed Fiscal Year 2019/20 CIP

I am pleased to provide you the following comprehensive document that includes descriptions and the status of currently budgeted projects as well as proposed projects in the categories described later in this letter. This document guides the City in the funding and scheduling of infrastructure improvement projects for fiscal year 2019/20 and provides insights into project and funding needs over the next five years. Due to a recent Council request to confirm the prioritization of bicycle projects, new bicycle and pedestrian projects are not included in this year's CIP. These projects are scheduled for Council consideration in July and may result in the CIP being amended. A donation to fund several bicycle and pedestrian projects is also pending. The opportunity to receive these donated funds is anticipated to occur concurrently with the recommended adoption of this budget. Similarly, this CIP does not include consideration of needed City Hall improvements. A presentation and recommended next steps for City Hall is scheduled for Council in August. The CIP does not include routine infrastructure maintenance efforts such as the annual pavement and concrete maintenance projects; you will find these located in the proposed Operating Budget.

Development of a 10-year CIP

New infrastructure needs and the maintenance of existing infrastructure in the next ten years will be significant. Several study sessions with Council this past spring summarized these potential needs and the opportunities to fund these needs into the future. Development of a 10-year CIP will assist in the prioritization and funding of these projects. It is expected that considerable input from the public and Council will go into this document and ample time will be needed to complete. The initial development of the plan has started and Council input will be scheduled later this summer and fall outside of the normal budget process. The goal is to have a 10-year CIP included in the FY 2020/21 budget.

Completed Plans Driving the CIP

Community-Driven Master Plans and Asset Management Plans continue to guide how we build our city's infrastructure. With the completion of the Storm Drain Master Plan and the Citywide Building Condition Assessment in FY 2018-19 combined with the recently completed plans (Bicycle Transportation Plan, ADA Transition Plan, Pedestrian Master Plan, School Walk Audit, the Santa Clara County Expressway Plan, the Stevens Creek Corridor Park Master Plan and Restoration Plan, the McClellan Ranch Preserve Master Plan, and the Regnart Road Slope Stability study), we now have a more complete picture of our infrastructure maintenance needs. Many of our current and new projects are identified as priorities in these adopted master plans.

As the Citywide Parks and Recreation Master Plan and the Stevens Creek Corridor Park Chain Master Plan – McClellan to Stevens Creek Blvd are completed we anticipate that those guidance documents will cast a new focused emphasis throughout the CIP for the future. Possible acquisition of Lawrence-Mitty and a resulting Lawrence-Mitty Park Master Plan will also have an impact.

Infrastructure Focus

Just as we relied on the 2016 Bicycle Transportation Plan to drive several large projects in previous CIP this year, we relied on the Citywide Building Condition Assessment and the Regnart Road Slope Stability study to identify and prioritize projects. Both studies identified significant deferred maintenance that will require a sizeable long-term investment over multiple years. Given the magnitude of the projected cost, these projects are programmed over several years with the majority of the projects residing on the unfunded list. Two projects proposed for next year that were identified in these studies include Regnart Road Improvements Phase 1 and the Sports Center Seismic Retrofit.

This year's CIP was also heavily influenced by the Community's and City Council's desire to enhance and expand City facilities. This is exemplified by three projects that were on the "Unfunded" project list; All-Inclusive Playground, Library Expansion and McClellan Ranch Preserve Community Garden. Based on community support and City Council direction from the May 13, 2019 Study Session these were moved into Category 1 – New Projects for FY 2019-20.

Mobility and Transportation

Category 3 projects in this year's CIP include projects that are already budgeted and carried over for implementation. Many of these projects were identified as a priority in the 2016 Bicycle Transportation Plan and the 2018 Pedestrian Transportation Plan. These projects include providing separated bike lanes on McClellan Road (Imperial to Stelling), Regnart Creek Trail design, McClellan Road Sidewalk Improvements, Carmen Road Pedestrian / Bike Bridge feasibility Study, Blackberry Farm Entrance Road feasibility study and separated bike lanes on Stevens Creek Boulevard from Wolfe Road to Tantau Avenue. Bicycle/pedestrian improvement projects that may be funded from a donation from Apple are either already budgeted and being constructed or included in the unfunded project list. In the event that the City Council accepts the donation, the proposed CIP will be adjusted to reflect the additional projects.

The categories in this document were modified slightly this fiscal year to more closely reflect Department priorities and to provide the City Council a better structure and perspective on areas of the proposed CIP where they have the most discretion. A fourth category was added this year to identify projects with external funding. Projects in this category secured grant funding, are eligible for grant funding or received funding through a donation. Funding into the CIP for FY 2020/21 through FY 2023/24 from the capital reserves is anticipated to be approximately \$1.5M annually. Several new projects are proposed for this timeframe that will expend this funding such as the Citywide Building Condition Assessment Phase 2, Sports Center Interior Improvements, Creekside Park Improvements, Jollyman Park Improvements, Storm Drain Improvements Phase 1, and the Regnart Road Improvements Phase 2. Each of these projects continue work on priorities identified

in various master plans, condition assessments and studies. Remaining new projects not part of a previously funded project have been moved to the unfunded category.

On a cautionary note, the volatility of the construction market continues to affect our projects. On average the number of bids received per project is dropping while the costs continue to rise. We continually adjust our cost estimates based on the latest cost data received but the rising costs do affect what we can deliver. This is particularly evident on the McClellan Road Bike Corridor Program which proposed a separated bike lane from Byrne Road to Torre Avenue for \$5.289M. Recent bids received for the first phase of this four phase program exceed \$4.1M. This program and all Bike/Pedestrian projects that are either currently funded or proposed for funding in fiscal year 2019/20 are scheduled for Council consideration in July and revised project estimates will be available at that time.

The CIP Funding Summary table on page 1, immediately following this letter provides information on which fund would be used for the project, what master plans are the source for the project, and the priority level for the project. Newly proposed projects are listed below.

Fund Types for CIP

Tax Supported Funds

Capital Improvement Fund (General Fund)

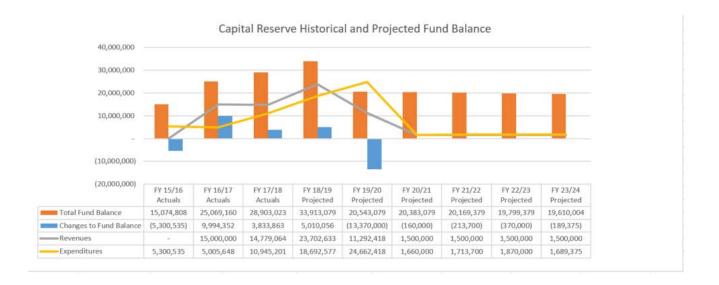
The General Fund is the primary operating fund for governmental services. Within the General Fund, the Capital Improvement Fund is utilized for the acquisition or construction of major capital facilities. A copy of the Capital Improvement Policy is attached at the end of this letter.

Capital Reserve (General Fund)

The City's Capital Reserve is intended to be used for capital improvement projects in the City. Funding for this reserve is governed by the City's Assigned and Unassigned Fund Balance and Use of One Time Funds Policy that can be found in the Financial Policies and Schedules section of the City's proposed and final budget documents. Per that policy, any unassigned fund balance in the General Fund at year-end over \$500,000 will be transferred to the Capital Reserve.

The Capital Reserve is projected to end fiscal year 2018-19 with \$33.9 million in fund balance due primarily to a large transfer in from the General Fund of excess unassigned fund balance as part of the FY18-19 Mid-Year Financial Report. At the end of the five year forecast it is projected that the capital reserve will end FY23/24 with \$19,610,004 in fund balance.

Changes to fund balance are derived by taking any projected transfer in from the General Fund (assumes at \$0 for the forecast period) and then subtracting total funded project costs for that fiscal year. Based on the FY18/19 Proposed Five Year Capital Improvement Program and the General Fund Five Year Forecast the following chart shows historical actuals and projected estimates for the next five years for the Capital Reserve.



Stevens Creek Corridor Park Capital Projects

This fund pays for the design and construction of the Stevens Creek Corridor Park projects.

Special Revenue Funds

Storm Drain Improvement Fund

This fund pays for the construction and maintenance of storm drain facilities, including drainage and sanitary sewer facilities. Revenues are collected as a line item on the city's behalf via the County property tax billing.

Park Dedication Fund

This fund pays for the activity granted by the business and professions code of the State of California in accordance with the open space and conservation element of the City's General Plan. Revenues are collected as a development "in-lieu" fee with all new residential development.

Transportation Fund

This fund pays for expenditures related to the maintenance and construction of City streets. . Revenues are collected from Vehicle License Fees, Gas Tax, Measure B, VERBS, Cal Recycle State Grant funding (for rubberized pavement) as well as SB1 dollars.

Transportation Impact Fee

This fund pays for the cost of transportation improvements required to serve new development. Impact fees are one-time charges on new development, additions to existing structures, change in use, or similar construction activity that requires a building permit, collected and used by the City to cover the cost of capital facilities and infrastructure that are required to serve new growth.

Housing & Community Development

This fund pays for the Federal Housing and Community Development Grant Program activities administered by the City. This fund also pays for activities related to the Below Market Rate

Housing Program. Revenues are collected as a development "in-lieu" fee with all new residential development.

Enterprise Funds

Blackberry Farm Golf Course Fund

This fund pays for operating costs related to the Blackberry Farm Golf Course. Revenues are collected as fees from users of the golf course.

Sports Center Fund

This fund pays for operating costs related to the Sports Center. Revenues are collected as fees from users of the Sports Center.

Recreation Programs Fund

This fund pays for operating costs related to the City's community centers and park facilities. Revenues are collected as fees for recreation programs at the City's community centers and park facilities.

Priorities

As a tool to help make decisions about funding and the scheduling of resources, each project was prioritized using the following two category criteria:

- a. Priority One
 - Identified as priority in adopted master plan, building condition assessment or study. Health & safety, reliability & resiliency and cost effectiveness & comfort are all considered.
 - ii. Exigent Project (Emergency Repair, Grant Opportunity, Limited Outside funding availability)
 - iii. Community Enhancement (includes projects with significant support)
 - iv. Ongoing project with prior year funding
- b. Priority Two
 - i. Project identified as lower priority project in an adopted master plan.
 - ii. Project with incomplete/Inadequate funding sources or delayed funding.

Project Categories

Category 1 - New Projects

These are newly proposed projects to be funded in FY 2019-20

- All-Inclusive Playground
- Library Expansion
- McClellan Ranch Preserve Community Garden Improvements
- Quinlan Preschool Shade Structure

- Regnart Road Improvements Phase 1: Sta 28+40 to 29+80 (Retaining Wall)
- Sports Center Seismic Retrofit

Category 2 - Existing Projects - Multi-Year Funding

These projects have been funded in current or previous budget documents, and continued funding is required to continue implementation.

- ADA Improvement
- Street Light Installation Annual Infill

In order to be responsive to an increased number of requests received from the community the proposed funding level for the Street Light Installation – Annual Infill project was increased in this CIP from \$30,000 to \$75,000 annually.

<u>Category 3 - Existing Projects - Completely Funded (To be carried over)</u>

These projects are funded in the current year budget but are not complete, so existing funding will be carried over without augmentation. Based on recent construction bids received, the remaining projects in the 2016 Bike Plan Implementation program (Bicycle Boulevards Implementation, McClellan Rd Bike Corridor – Stelling Rd. to Torre Ave. Separated Bike Lane, McClellan Rd Bike Corridor – Signal/Intersection Improvements at DeAnza/Pacifica, and McClellan Rd Bike Corridor – Stelling Rd. to Imperial Ave Separated Bike Lane) will require additional funding. These projects are scheduled for Council consideration in July and may result in the CIP being amended.

Category 4 - Projects with External Funding

These projects have secured partial grant funding, are eligible for grant funding or are partially or fully funded by donations (e.g. Solar EV Charger at Sports Center)

Unfunded Projects

Although these projects are not proposed for funding at this time, through a community, City Council, or staff proposal, they are tracked in this budget document.

Project Cost Estimates

Following are the project description and budget sheets for the five-year CIP budget plan. The estimated project costs shown are inclusive of all anticipated direct and indirect costs, including for administration and management of the project, design, community outreach, permits, construction management and inspections, internal cost allocation, and the construction contract.

FY 2019 CIP Accomplishments

Notable accomplishments in FY2018-19 include the following:

Completion of the following projects:

De Anza Median Island Landscaping Phase 1

- McClellan Road Sidewalk Phase 2
- Interpretive Signs for City Hall Demonstration Garden
- Senior Center Repairs Acoustical Panel Replacement
- Sports Center Upgrades LED Message Sign
- Interim City Hall Feasibility Study
- Junipera Serra Trail Feasibility Study
- Citywide Building Condition Assessment Sports Center Seismic Analysis
- Regnart Creek Trail Feasibility Study

Projects that have met significant progress milestones include:

- McClellan Ranch West Parking Lot Improvement: under construction;
- McClellan Road Bikeway Phases 1A & 1B under construction;
- Bike Boulevard Improvements Phase 1 design complete
- Blackberry Farm Pool Replastering design complete
- Street light Installation Randy Lane & Larry Way design complete

Two projects that were included in FY 2019 CIP, Existing Projects – Multi –Year Funding are not recommended for the FY 2020 CIP, we have moved these requests into the Operating budget.

- Capital Project Support
- CIP Preliminary Planning & Design

Respectfully submitted,

lozan A. Jee

Roger Lee

Acting Director of Public Works

Capital Improvement Policy - FISCAL POLICIES

PURPOSE

To establish a Capital Improvement Policy to assist in future planning.

SCOPE

All anticipated Capital Improvement Projects for the current fiscal year plus four additional fiscal years.

POLICY

The City will prepare and update a five year Capital Improvement Plan (CIP) encompassing all City facilities

Projects included in the CIP will have complete information on the need for the project (project justification), description and scope of work, total cost estimates, future cost estimates, future operating and maintenance costs and how the project will be funded.

An objective process for evaluating CIP projects with respect to the overall needs of the City will be established through a priority ranking of CIP projects. The ranking of projects will be used to allocate resources to ensure priority projects are completed effectively and efficiently.

Changes to the CIP such as addition of new projects, changes in scope and costs of a project or reprioritization of projects will require City Manager and City Council approval.

The City will maintain its physical assets at a level adequate to protect the City's capital investment and to minimize future operating maintenance and replacement costs. The City recognizes that deferred maintenance increases future capital costs, thus placing a burden on future residents. Therefore, the budget will provide for adequate maintenance and the orderly replacement of capital plant and equipment from current revenues when possible.

The City will determine the least costly funding method for its capital projects and will obtain grants, contributions and low cost state or federal loans whenever possible.

The City will utilize "pay-as-you-go" funding for capital improvement expenditures considered recurring, operating or maintenance in nature. The City may also utilize "pay-as-you-go" funding for capital improvements when current revenues and adequate fund balances are available or when issuing debt would adversely affect the City's credit rating.

The City will consider the use of debt financing for capital projects under the following circumstances:

- When the project's useful life will exceed the terms of the financing
- When resources are deemed sufficient and reliable to service the long-term debt
- When market conditions present favorable interest rates for City financing
- When the issuance of debt will not adversely affect the City's credit rating and debt coverage ratios.

CAPITAL IMPROVEMENT PROGRAM FUNDING SUMMARY

Five Year Capital Improvement Program

Fiscal Years 2020-2024~ Proposed CIP

Funding Types

BBF - Blackberry Farm Enterprise Fund (560) (restricted use category)

DIL - Developer in Lieu Fund (restricted use category)

DON - Donation

PD - Park Dedication Fund (280) (restricted use category) GF - General Fund (420/429) (unrestricted)

RP - Recreation Program Enterprise Fund (580) (restricted use category)

iii. Routine Repair /maint. - includes small projects aggregated into a single project ii. Exigent Project (emergency repair, grant opportunity, safety priority, etc.)

iv. Ongoing Project with prior year funding

Priority 2

i. Identified as priority in adopted master plan

Priority Type Priority 1 i. Identified as lower priority in adopted infrastructure plan
 ii. Incomplete /inadequate funding or delayed funding

SC - Sports Center Enterprise Fund (570) (restricted use category)

SCCP - Stevens Creek Corridor Park Capital Projects Fund (427) (restricted use category) SD - Storm Drain Improvement Fund (210) (restricted use category) TF - Transportation Fund (270) (restricted use category)

Approved Plan(s)

ADA - ADA Transition Plan

BCA - Building Condition Assessment CCMP - Civic Center Master Plan

BTP - Bicycle Transportation Plan

EP - Santa Clara County Expressway Plan

GP - General Plan

MPP - McClellan Ranch Preserve Master Plan

RRGE - Regnart Road Geotechnical Evaluation PMP - Pedestrian Master Plan

SCC - Stevens Creek Corridor Park Master Plan and Restoration Plan (2006)

SDMP - Storm Drain Master Plan

| CATEGORY 1 - NEW PROJECTS | | | | | | | | | | | |
|---|-----------------|------------------|----------|-------------|--------------------------|--------------------------|----------------------|-----------|-----------|-----------|-----------|
| Description | Funding Type | Approved Plan | Priority | Prior Years | Prior Years Total Budget | Other Funding Sources | FY 2020 | FY 2021 | FY 2022 | FY 2023 | FY 2024 |
| All Inclusive Playground (\$1.448M Grant, \$1.2 Local Share, \$2.852 donations) | 49 | | | 30,000 | 5,530,000 | 4,300,000 | 5,500,000 | | | | |
| Library Expansion | GF | CCMP | 1 | | 5,000,000 | 5,050,000 | 5,000,000 | | | | |
| McClellan Ranch Preserve Community Garden Improvements | GF | | | | 1,500,000 | | 1,500,000 | | | | |
| Quinlan Preschool Shade Structure | GF | | 1 | | 125,000 | | 125,000 | | | | |
| Regnart Road Improvements Phase 1: Sta 28+40 to 29+80 (Retaining Wall) | GF | RRGE | 1 | | 1,150,000 | | 1,150,000 | | | | |
| Sports Center Seismic Retrofit | GF | BCA | 1 | | 1,275,000 | | 1,275,000 | | | | |
| Citywide Building Condition Assessment Implementation Phase 2 | GF | BCA | 1 | | 1,500,000 | | | 1,500,000 | | | |
| Sports Center - Interior Improvements | GF | | | | 1,548,700 | | | | 1,548,700 | | |
| Creekside Park Improvements | GF | | | | 850,000 | | | | | 850,000 | |
| Jollyman Park Improvements | GF | | | | 850,000 | | | | | 850,000 | |
| Storm Drain Improvements Ph 1 (Pumpkin Dr & Cranberry Dr) | GF | AWQS | 1 | | 714,375 | | | | | | 714,375 |
| Regnart Road Improvements Phase 2: Sta 36+30 to 36+80 (Retaining Wall) | GF | RRGE | 1 | | 800,000 | | | | | | 800,000 |
| Totals Category 1 | | | | 30,000 | 19,328,700 | | 9,350,000 14,550,000 | 1,500,000 | 1,548,700 | 1,700,000 | 1,514,375 |

| CATEGORY 2- EXISTING PROJECTS - MULTI-YEAR FUNDING | | | | | | | | | | | |
|--|-----------------|------------------|----------|------------------------------|--------------|--------------------------|---------|---------|---------|---------|---------|
| Description | Funding Type | Approved Plan | Priority | Priority Prior Years Total E | Total Budget | Other Funding Sources | FY 2020 | FY 2021 | FY 2022 | FY 2023 | FY 2024 |
| ADA Improvements | GF | GP/ADA | 1 | 245,000 | 000'569 | | 80,000 | 85,000 | 000'06 | 000'56 | 100,000 |
| Street Light Installation - Annual Infill | GF | GP | 2 | 30,000 | 405,000 | | 75,000 | 75,000 | 75,000 | 75,000 | 75,000 |
| Totals Category 2 | | | | 275,000 | 1,100,000 | | 155,000 | 160,000 | 165,000 | 170,000 | 175,000 |

Five Year Capital Improvement Program Fiscal Years 2020-2024~ Proposed CIP

| CATEGORY 3 -EXISTING PROJECTS - COMPLETELY FUNDED (TO BE CARRIED OVER) | | | | | | | | | | | |
|---|---------|----------|----------|-------------|--------------|---------------|---------|---------|----------|---------|---------|
| Description | Funding | Approved | Priority | Prior Vears | Total Budget | Other Funding | EV 2020 | EV 2021 | 67 202 Z | EV 2023 | FV 2024 |
| | Туре | Plan | | 1101 15413 | | Sources | 11 2020 | 11 2021 | 11 2022 | 5555 | 11 2027 |
| | | | | | | | | | | | |
| 2016 Bicycle Plan Implementation | | GP/BTP | 1 | | | | | | | | |
| a. McClellan Road Separated Bike Corridor | | | | | | | | | | | |
| i. Stelling Rd to Imperial Ave Separated Bike Lane (Phase 1A) | | | | 2,548,756 | 2,548,756 | | | | | | |
| ii. Signal/Intersection Improvements at Bubb and at Stelling (Phase 1B) | | | | 1,581,920 | 1,581,920 | | | | | | |
| b. Stevens Creek Boulevard Class IV Bikeway Installation Phase I (Apple Funded) | DIL | ВТР | 1 | 1,800,000 | 1,800,000 | | | | | | |
| Blackberry Farm Entrance Road Improvements - Feasibility | GF | | | 75,000 | 000'52 | | | | | | |
| Carmen Road Pedestrian / Bike Bridge Study | GF | GP/BTP | 1 | 100,000 | 100,000 | | | | | | |
| City Bridge Maintenance Repairs | TF | GР | 1 | 700,000 | 000'002 | | | | | | |
| Citywide Parks and Recreation Master Plan and CEQA Analysis | ЭБ | В | 1 | 000'009 | 000'009 | | | | | | |
| Lawrence - Mitty Park | DIL | GP | 2 | 8,170,994 | 8,170,994 | | | | | | |
| Lawrence-Mitty Park Master Plan (DEV. FUNDED) | DIL | | 2 | 100,000 | 100,000 | | | | | | |
| McClellan Rd. Sidewalk Improvements - Phase 2 | TF | GP/PMP | 1 | 2,035,000 | 2,035,000 | | | | | | |
| McClellan Rd. Sidewalk Installation - Rose Blossom Dr. to Hwy 85 Overcrossing | GF | GP/PMP | 1 | 430,000 | 430,000 | | | | | | |
| McClellan West Parking Lot Improvement | GF | GP | 1 | 950,000 | 000'056 | | | | | | |
| Memorial Park Master Plan & Parking Study | GF | GP | 2 | 150,000 | 150,000 | | | | | | |
| Regnart Creek Trail - Feasibility and Design | GF | ВТР | 1 | 480,000 | 480,000 | | | | | | |
| Senior Center Repairs | GF | GP | 2 | 200,000 | 200,000 | | | | | | |
| Sidewalk Improvements - Orange & Byrne (\$34,495 DIL) | TF/DIL | GP/PMP | 1 | 3,888,000 | 3,888,000 | | | | | | |
| Stevens Creek Blvd. and Bandley Signal Upgrades (\$25,658 DEV. FUNDED) | DIL/GF | GP | 2 | 150,000 | 150,000 | | | | | | |
| Stevens Creek Corridor Park Chain Master Plan - McClellan Rd to Stevens Creek Blvd. | GF | GP | 1 | 610,000 | 610,000 | | | | | | |
| Street Light Installation - Randy Ln. & Larry Wy. | GF | GP | 1 | 367,000 | 367,000 | | | | | | |
| Street Light Replacement - Citywide (Labor Only) | GF | GP | 1 | 200,000 | 200,000 | | | | | | |
| Totals Category 3 | | | | 25,136,670 | 25,136,670 | | | | | | |

| CATEGORY 4 - PROJECTS with EXTERNAL FUNDING (Grant, Donations) | | | | | | | | | | | |
|--|-----------------|------------------|----------|-------------|-------------------------------------|--------------------------|---------|---------|---------|---------|---------|
| Description | Funding Type | Approved Plan | Priority | Prior Years | Priority Prior Years Total Budget 0 | Other Funding Sources | FY 2020 | FY 2021 | FY 2022 | FY 2023 | FY 2024 |
| Solar EV Chargers @ Sports Center(BAAQMD & SVCE Grant Reimburseable) | GF | | | | 165,000 | 100,000 | 165,000 | | | | |
| Totals Category 4 | | | | 0 | 165,000 | 100,000 | 165,000 | 0 | 0 | 0 | 0 |

Category 1 – New Projects

All Inclusive Playground



DESCRIPTION

Design and construct an all-inclusive playground at Jollyman Park.

Estimated Project Cost: \$5,530,000 Location: Jollyman Park

Funding: Grant \$1,448,000
Capital Improvement \$1,230,000
Donations \$2,852,000
Requesting Dept.: Parks & Rec.

PROJECT JUSTIFICATION

Community input secured during the Parks & Recreation System Master Plan process favors having an All-Inclusive play area in Cupertino. In October 2018, the City Council unanimously endorsed applying for grant funding from Santa Clara County for an All-Inclusive Playground at Jollyman Park. In December the City was notified that they were awarded a \$1.448M grant for construction. This playground will replace the existing playground.

OPERATING BUDGET IMPACTS:

Anticipated to be a slight impact to the Operating Budget due to the specialized nature of the play equipment. By accepting the grant, the City agrees to construct and maintain the playground for 20 years.

Library Expansion - "Perch" Option



DESCRIPTION

Develop a design and construct an approx. 4,400 SF addition to the Library building for a "program room" that will seat up to 130 to serve as a meeting space for library events. Using the "Perch" option from the Civic Center Master Plan.

Estimated Project Cost: \$10,050,000 Location: Library

Funding: Capital Improvement Fund Requesting Dept.: Public Works

PROJECT JUSTIFICATION

City Council approved the Civic Center Master Plan on July 7th, 2015, in the master plan the preferred option for an expansion to the Library was the "Perched" option. This expansion would be approximately 4,400 SF and accommodate 130 seats. This expansion would provide alternative meeting space and program space for the library operator. This project includes extensive community outreach. Approximately \$1.5M of the total projected cost will be allocated to develop additional parking for the Civic Center.

OPERATING BUDGET IMPACTS:

Slight impacts to the Operating Budget are anticipated due to the increased size of the building.

McClellan Ranch Preserve Community Garden Improvements – Construction and Trash Encl.



DESCRIPTION

Reconstruct the existing community garden based on the design developed in FY 2017-18. The project includes reconfiguration of the garden plots, improved ADA accessibility to and within the garden, installation of new perimeter fencing, irrigation distribution system and informal meeting area. Screen the existing trash/debris boxes from McClellan Road. This would include a concrete pad for the boxes.

Estimated Project Cost: \$1,500,000 Location: McClellan
Funding: Capital Improvement \$575,000 Ranch Preserve

Parkland Dedication \$925,000 Requesting Dept.: Parks & Rec.

PROJECT JUSTIFICATION

This project will implement the approved conceptual design for the McClellan Ranch Community Garden Improvements project. The goals of this project are to increase the number of garden plots thereby reducing the number of residents on the waiting list, improve ADA accessibility, improve the water distribution system throughout the garden, increase the aesthetics and sense of community and provide increased protection from non-beneficial wildlife. Currently the trash containers are in the open, visible from McClellan Road, and attract illegal dumping. Screening the trash containers will help discourage illegal dumping at McClellan Ranch Preserve.

OPERATING BUDGET IMPACTS:

An improved water distribution system should result in an overall water usage reduction. Improved fencing and more efficient garden configuration should reduce the need for additional pest control. Additional plots and a renewed emphasis on proactive management will require additional staff commitment. The staff time is included in the operating budget.

Quinlan Preschool Shade Structure



DESCRIPTION

Design and construct a new shade structure over the existing play area and sand box at the preschool.

Estimated Project Cost: \$125,000 Location: Quinlan Comm. Ctr.

Funding: Capital Improvement

Requesting Dept.: Parks & Rec.

PROJECT JUSTIFICATION

The current playground has a shade structure that is ineffective, leaving young preschool students in direct sunlight during use of the playground. The current shade structure is too small and sits squarely over the top of the playground, doing little to provide needed shade.

OPERATING BUDGET IMPACTS:

This project is not expected to impact Operating expenses.

Regnart Road Improvements Phase 1: Sta 28+40 to 29+80 (Retaining Wall)



DESCRIPTION

Phase 1 will construct a retaining wall to stabilize the road slope to the creek from Sta 28+40 to 29+80 (approx. 140 LF).

Estimated Project Cost: \$1,150,000 Location: Regnart Road

Funding: Capital Improvement

Requesting Dept.: Public Works

PROJECT JUSTIFICATION

This project continues the stabilization efforts along Regnart Road and compliments the 2017 Outfall Repair and Slope Stabilization project and the Retaining wall project. The 2017 Regnart Road Slope Stability Study identified several areas along Regnart Road that exhibit poor drainage characteristics, slope stability concerns that require partial road reconstruction in order to avoid costly road or slope failures and lengthy road closures. Proposed improvements include additional drainage structures, regrading/repaving the road to drain towards the creek, slope stabilization and erosion control measures and retaining walls.

OPERATING BUDGET IMPACTS:

This project should minimize or prevent costly emergency responses by maintenance crews resulting in a savings to the operating budget.

Sports Center – Seismic Retrofit



DESCRIPTION

Design and construct structural upgrades to the Sports Center for increased resiliency in the event of an earthquake.

Estimated Project Cost: \$1,275,000 Location: Sports Center

Funding: Capital Improvement

Requesting Dept.: Public Works.

PROJECT JUSTIFICATION

The Citywide Building Condition Assessment (BCA) identified several areas of concern with the Sports Center facility. Several structural deficiencies were identified that were deemed high priority. Based on the recommendations of the BCA this project will complete the following improvements:

- Additional shear walls added to each side of the building
- Concrete column reinforcement
- Reinforce the balcony frame in the walkways
- Reinforce the roofs structural capacity to reduce the vibration

OPERATING BUDGET IMPACTS:

This project is not anticipated to impact the Operating budget.

Citywide Building Condition Assessment Implementation Phase 2



DESCRIPTION

Implement recommendations at the Senior Center, Monta Vista Recreation Center and Service Center (Administration and Mechanics shops) identified as a priority in the Comprehensive Facility Condition and Use Assessment.

Estimated Project Cost: \$1,500,000 Location: Various Locations

Funding: Capital Improvement Fund

Requesting Dept.: Public Works

PROJECT JUSTIFICATION

The 2017/18 Comprehensive Facility Condition and Use Assessments project assessed the condition of nearly every City owned facility Senior Center, Monta Vista Recreation Center and Service Center (Administration and Mechanics shops) were identified as high priority facilities with significant deficiencies that need to be addressed to avoid costly repairs and extended service interruptions.

OPERATING BUDGET IMPACTS:

As older equipment is replaced with energy efficient equipment and as building systems are upgraded significant, savings are expected in both maintenance and energy costs.

Sports Center – Interior Upgrades



DESCRIPTION

Design and implement the following, as available funding permits: 1) renovate the second floor restrooms; 2) renovate the women's locker room and shower; 3) renovate the men's locker room and shower; 4) renovate the front lobby counter.

Estimated Project Cost: \$1,548,700 Location: Sports Center

Funding: Capital Improvement

Requesting Dept.: Parks & Rec.

PROJECT JUSTIFICATION

The last major upgrades to the building were in 2004 and the facility is in need of some minor upgrades, due to wear-&-tear and weathering. These improvements will improve user experience and attract new users. This project will continue the modernization program and increase the attractiveness of the facility. This project funds the construction of the improvements, design was completed under a previous budget appropriation.

OPERATING BUDGET IMPACTS:

The Sports Center is requiring increased maintenance as the facility ages and improvements wear out. The renovation of these four areas will result in fewer maintenance calls and no net increase to the Operating Budget.

Creekside Park Improvements



DESCRIPTION

Location:

Identify improvements for the existing Creekside Park, design and construct those improvements.

Cost estimate is a placeholder only, actual costs will be determined once projects are identified through a park specific development plan.

Creekside Park

Estimated Project Cost: Design = \$100,000

Construction: \$750,000

Funding: Capital Improvement Fund

Requesting Dept.: Parks & Rec.

PROJECT JUSTIFICATION

The City Council reviewed the Cupertino Parks and Recreation System Master Plan in April, 2019. The master plan recommended renovating the site as a neighborhood recreation and sports hub. The short term goals were to sustain existing park uses and evaluate long-term opportunities to expand the recreation building and reactivate or repurpose the concession area. The long term goals were as follows: coordinate with Public Works to implement recreation building recommendations; develop site master plan and evaluate options to increase sports playing capacity; consider artificial turf sport fields; add full basketball court if space allows; add nature play elements to existing play area; provide trailhead amenities; connect via trails and bike lane network to Cupertino High, Wilson Park and Civic Center/Library.

OPERATING BUDGET IMPACTS:

Impacts to the Operating Budget cannot be determined at this time, the impacts will be dependent on the facility installed.

Jollyman Park Improvements



DESCRIPTION

Identify improvements for the existing Jollyman Park, design and construct those improvements.

Cost estimate is a placeholder only, actual costs will be determined once projects are identified through a park specific development plan.

Estimated Project Cost: Design - \$100,000

Construction - \$750,000

Funding: Capital Improvement

Requesting Dept.: Parks & Rec.

Location: Jollyman Park

PROJECT JUSTIFICATION

The City Council reviewed the Cupertino Parks and Recreation System Master Plan in April, 2019. The master plan included recommendations for Jollyman Park. The master plan recommended renovating the site as a neighborhood and community hub for recreation programs, activities and sports. The short term goals were as follows: sustain existing park uses; consider adding an all-inclusive, destination play area; add a picnic shelter and group seating; provide all-weather loop path; add neighborhood-serving event infrastructure and utilities. The long term goals were as follows: consider adding diverse amenities, such as outdoor fitness equipment/par course or full size basketball court; consider development of other new facilities; provide inviting connection to bikeway

This project would construct improvements as specified in the Jollyman Park Development Plan.

OPERATING BUDGET IMPACTS:

Impacts to the Operating Budget cannot be determined at this time, the impacts will be dependent on the facility installed.

Storm Drain Improvements Phase 1 (Pumpkin Dr & Cranberry Dr)



DESCRIPTION

Design and construct storm drain improvements at high priority locations identified in the updated Storm Drain Master Plan. The goal of the improvements is to minimize the potential for localized flooding of streets and private property.

Estimated Project Cost: \$714,375 Location: Various locations

Funding: Storm Drain Improvement

Requesting Dept.: Public Works

PROJECT JUSTIFICATION

City Council accepted the Storm Drain Master Plan on Jan. 15, 2019. The Storm Drain Master Plan identified and prioritized storm drain improvement projects. This project will fund implementation of the initial priorities (Pumpkin Fiesta – Phase 1). Phase 1 will increase the size of the pipes downstream of the railroad crossing.

OPERATING BUDGET IMPACTS:

This project has no increase in operating budget expenses. A net savings may result over time if the potential for localized flooding is reduced requiring reduced storm related responses by maintenance staff.

Regnart Road Improvements Phase 2: Sta 36+30 to 36+80 (Retaining Wall)



DESCRIPTION

Phase 2 will construct a retaining wall to stabilize the road slope to the creek from Sta 36+30 to 36+80 (approx. 50 LF).

Estimated Project Cost: \$800,000 Location: Regnart Road

Funding: Capital Improvement

Requesting Dept.: Public Works

PROJECT JUSTIFICATION

This project continues the stabilization efforts along Regnart Road and compliments the 2017 Outfall Repair and Slope Stabilization project and the Retaining wall project. The 2017 Regnart Road Slope Stability Study identified several areas along Regnart Road that exhibit poor drainage characteristics, slope stability concerns that require partial road reconstruction in order to avoid costly road or slope failures and lengthy road closures. Proposed improvements include additional drainage structures, regrading/repaving the road to drain towards the creek, slope stabilization and erosion control measures and retaining walls. This is Phase 2 of 6.

OPERATING BUDGET IMPACTS:

This project should minimize or prevent costly emergency responses by maintenance crews resulting in a savings to the operating budget.

Category 2 – Existing Projects – Multi-Year Funding

ADA Improvements



DESCRIPTION

This is an ongoing program, funded annually, to improve accessibility at all public facilities throughout the City.

Estimated Project Cost: \$450,000 (5-year) Location: Various Locations

\$80,000 FY19/20, \$85,000 FY 20/21, \$90,000 FY 21/22, \$95,000 FY 22/23, \$100,000 FY 23/24

Funding: Capital Improvement

Requesting Dept.: Public Works

PROJECT JUSTIFICATION

An update of the City's ADA Transition Plan was completed in April 2015. The plan identifies improvements needed and priorities to achieve compliance with ADA in public buildings, parks, and the public right of way.

OPERATING BUDGET IMPACTS:

There are no anticipated impacts to the Operating Budget.

Street Light Installation – Annual Infill



DESCRIPTION

Design and install street lights on an as needed basis.

Estimated Project Cost: \$375,000 (5-year) Location: Various

\$75,000 annually

Funding: Capital Improvement

Requesting Dept.: Public Works

PROJECT JUSTIFICATION

There are areas of the city where street light spacing is insufficient to meet current standards for illumination. Several locations are identified annually for infill with one or two lights. An annual appropriation will allow these deficiencies to be readily addressed.

OPERATING BUDGET IMPACTS:

This project will use staff time for the installation of these lights. Additional annual energy costs will be extremely minor. Both of these costs are included in the department's FY 2018-19 Operating Budget.

Category 3 – Existing Projects - Completely Funded

2016 Bike Plan Implementation



DESCRIPTION

Design and construct high priority improvements of the 2016 Bicycle Transportation Plan. The following projects are proposed to continue or begin in FY 2017-18:

- I-280 Channel Trail Feasibility Study (\$250,000)
- UPRR Trail Feasibility Study (\$250,000)
- Bicycle Wayfinding Program (\$60,000)
- Bicycle Blvds Implementation (\$1,417,000)
- McClellan Rd Bike Corridor (\$5,289,000)
 - Stelling Rd to Imperial Ave Separated Bike Lane
 - Signal/intersection improvements at Bubb and at Stelling
- Regnart Creek Trail, Feasibility Study

Budgeted Amount: \$7,266,000 Location: Various Locations

Requesting Dept.: Public Works

PROJECT JUSTIFICATION

The 2016 Bicycle Transportation Plan identifies improvement needed and priorities to enhance and promote safer bicycle transportation in the City.

OPERATING BUDGET IMPACTS:

Additional maintenance costs are anticipated to maintain the separated bike lanes free of debris and to repaint the green bike lanes as necessary. Any extra costs are anticipated to be minor and will be included in the FY 2019-20 Operating Budget.

Stevens Creek Boulevard Class IV Bikeway Installation Phase I (Dev. Funded)



DESCRIPTION

Design and construct a separated bikeway along Stevens Creek Blvd from the east end of the City to Wolfe Rd. Improvements include traffic signal modifications at Wolfe Rd, Finch Ave and Tantau Ave to provide separate bicycle phasing.

Budgeted Amount: \$1,800,000 Location: Stevens Creek Blvd. – East

City Limit to Wolfe Rd.

Requesting Dept.: Public Works

PROJECT JUSTIFICATION

The 2016 Bicycle Transportation Plan identifies improvement needed and priorities to enhance and promote safer bicycle transportation in the City. The number one priority of the Plan was to provide a separated Class IV bicycle lane on Stevens Creek Blvd. This project is the first phase to address that priority.

OPERATING BUDGET IMPACTS:

It is anticipated that separated bike lanes will require additional maintenance to sweep bike lanes clean of debris. This cost will be in addition to normal street sweeping operations and will be included in FY 2019-20 Operating budget.

Blackberry Farm Entrance Road Improvements - Feasibility



DESCRIPTION

Prepare a feasibility study on ways to improve pedestrian and bicycle access to Blackberry Park Farm and Stevens Creek Corridor Trail.

Budgeted Amount: \$75,000 Location: Blackberry Farm

Requesting Dept.: Rec. and Comm. Services


PROJECT JUSTIFICATION

Current access to Blackberry Farm for bicycles, pedestrians and vehicles is a narrow access road shared by all three groups. This feasibility study will identify and evaluate various concepts to improve access for non-vehicular visitors to the park.

OPERATING BUDGET IMPACTS:

There will be no Operating Budget impact as a result of this project. This project will use staff time for project management.

Carmen Road Pedestrian/Bike Bridge Study



DESCRIPTION

Prepare a feasibility study on ways to improve pedestrian and bicycle access across Stevens Creek Boulevard at Carmen Road.

Budgeted Amount: \$100,000 Location: Carmen Rd. at Stevens

Creek Blvd

Requesting Dept.: Public Works

PROJECT JUSTIFICATION

Currently there is no access across Stevens Creek Boulevard for bicycles and pedestrians at Carmen Road. This feasibility study will identify and evaluate various concepts to create safe access for non-vehicular traffic.

OPERATING BUDGET IMPACTS:

This project will require staff time to manage the work. Staff time for this project is included in the FY 2018-19 operating budget.

City Bridge Maintenance Repairs



DESCRIPTION

Design and construct bridge repairs recommended in the Caltrans Bridge Report along with additional improvements to prolong the useful life of the bridges.

Locations:

Stevens Creek Blvd., Homestead Rd and McClellan Rd. at Stevens Creek

Stevens Creek Blvd., Miller Ave. and Tantau Ave. at Calabazas Creek

Budgeted Amount: \$700,000 Locations: Various See Description

Requesting Dept.: Public Works

PROJECT JUSTIFICATION

The City of Cupertino owns and maintains a total of seven vehicular bridges. Caltrans inspects these bridges and prepares a biennial report detailing the recommended repairs. Six of the seven bridges require rehabilitation. The required minor rehabilitation includes the repairs as recommended in the Caltrans Bridge Report as well as additional work to prolong the life and use of the bridges. Approximately 88% of the project costs are eligible for Federal reimbursement through Caltrans' Bridge Preventive Maintenance Program (BPMP).

OPERATING BUDGET IMPACTS:

There are no anticipated impacts to the Operating Budget.

Citywide Parks and Recreation Master Plan and CEQA Analysis



DESCRIPTION

Prepare a long-range, city-wide park and recreation system master plan. The planning process will include an evaluation of the recreation services, a needs assessment, and substantial outreach to the community. The master plan will provide guidance regarding recreation services needs as well as future renovations and capital needs for recreation facilities, including parks and open space.

Budgeted Amount: \$600,000 Location: City Parks

Requesting Dept.: Rec. and Comm. Services

PROJECT JUSTIFICATION

The master plan will provide guidance and recommendations on how to meet the future demand for recreation services and programming, operations, and establish priorities for facility improvements and acquisitions. A comprehensive needs assessment and plan for recreation services will inform future capital improvements and operations for those services.

OPERATING BUDGET IMPACTS:

This project will use staff time for the management and development of the master plan , this time is included in the department's FY 2018-19 Operating Budget. Implementation of any specific recommendations will be a separate request and operating budget impacts will be assessed at that time.

Lawrence-Mitty Park



DESCRIPTION

Develop a neighborhood park on several acres of land adjacent to Saratoga Creek, near the intersection of Lawrence Expressway and Mitty, which is currently owned by the County and within the City of San Jose. Acquire the land, annex the land, design and construct the park.

Budgeted Amount: \$8,170,994 Location: Lawrence Expry. and Mitty

Requesting Dept.: Rec. and Comm. Services

PROJECT JUSTIFICATION

The City is under-served for neighborhood parks to meet the level of service goal of the City's General Plan. The east side of the City is particularly under-served.

OPERATING BUDGET IMPACTS:

A new park will require additional operation and maintenance and will require an increase in the Operating Budget. The additional cost will depend on the type and size of the improvements and will be identified at time of award.

Lawrence-Mitty Park Master Plan



DESCRIPTION

Develop a Master Plan for a proposed neighborhood park located on several acres of land adjacent to Saratoga Creek, near the intersection of Lawrence Expressway and Mitty Way.

Budgeted Amount: \$100,000 Location: Lawrence Expressway and

Mitty Way

Requesting Dept.: Rec. and Comm. Services

PROJECT JUSTIFICATION

The City is under-served for parks and open space to meet the level of service goal of the City's General Plan. The east side of the City is particularly under-served. With the acquisition and annexation of the site into the City the next step is to master plan the site to determine the best development options for the site.

OPERATING BUDGET IMPACTS:

This project is not expected to impact Operating expenses.

McClellan Road Sidewalk Improvements - Phase 2



DESCRIPTION

Design and construct sidewalk improvements along McClellan Road between Orange Avenue and San Leandro Avenue

Budgeted Amount: \$2,035,000 Location: McClellan Rd. between

Orange and San Leandro

Avenues.

Requesting Dept.: Public Works

PROJECT JUSTIFICATION

In 2013, staff completed a feasibility study for the installation of sidewalks along McClellan Road between Orange Avenue and San Leandro Avenue. McClellan Road has a high volume of pedestrian traffic due to the close proximity of Lincoln Elementary School, Kennedy Middle School and Monta Vista High School, and there are large segments of McClellan Road which currently lack sidewalks. Phase 1 of this project, which installs sidewalks along the less challenging segments, is currently being implemented. Phase 2 will install sidewalks along the remaining segments, which involve challenges such as acquiring right-of-way, relocation of utilities, etc., and will be implemented over a two-year period.

OPERATING BUDGET IMPACTS:

There are no anticipated impacts to the Operating Budget.

McClellan Rd. Sidewalk Installation – Rose Blossom Dr. to Hwy 85 Overcrossing



DESCRIPTION

Design and construct approximately 650 LF of sidewalk on the north side of McClellan between 85 and Rose Blossom.

Budgeted Amount: \$430,000 Location: McClellan Rd. – Rose

Blossom to Hwy 85 Overcrossing

Requesting Dept.: Public Works

PROJECT JUSTIFICATION

There is a sidewalk gap on the north side of McClellan Rd. between Rose Blossom and the Hwy 85 overcrossing, an active pedestrian area that is well used by students and other residents. Installing a sidewalk in this location will provide continuous access to and from local schools including De Anza College.

OPERATING BUDGET IMPACTS:

There are no anticipated impacts to the Operating Budget.

McClellan Ranch West Parking Lot Improvement



DESCRIPTION

Design and construct a new "green" meadow-style parking lot that is compatible with the creek environment at McClellan Ranch West, which was designed to have minimal impact to the site.

Budgeted Amount: \$950,000 Location: McClellan Ranch West

Requesting Dept.: Rec. and Comm. Services

PROJECT JUSTIFICATION

The McClellan Ranch West site was used informally for staff and overflow parking without a suitable, stable surface, and which is not available for use during wet weather due to mud. The opening of the Environmental Education Center in 2015 has increased the parking demand at McClellan Ranch Preserve. The removal of the Simms house on the McClellan Ranch West site advances the option to provide the additional needed parking with a suitable parking surface.

OPERATING BUDGET IMPACTS:

This project will formalize the existing use of this area. Minor impacts to the Operating budget are anticipated and are included in the FY 2018-19 Operating Budget.

Memorial Park Master Plan & Parking Study



DESCRIPTION

Develop a master plan for the renovation Memorial Park and evaluate the parking needs for Memorial Park, Senior Center, Sports Center and the Quinlan Community Center. The project may result in a future renovation project.

Budgeted Amount: \$150,000 Location: Memorial Park

Requesting Dept.: Rec. and Comm. Services

PROJECT JUSTIFICATION

A process to obtain community input and consensus will assist in formulating plans to renovate portions of the park including parking requirements and upgrades for surrounding facilities. This schedule for this Master Planning effort is subject to the completion of the Citywide Parks and Recreation System Master Plan.

OPERATING BUDGET IMPACTS:

This project will use staff time for the management and development of the master plan , this time is included in the department's FY 2018-19 Operating Budget.

Senior Center Repairs



DESCRIPTION

Design and construct a project to replace the ballroom acoustical panels.

Budgeted Amount: \$200,000 Location: Senior Center

Requesting Dept.: Public Works

PROJECT JUSTIFICATION

The acoustical panels in the ballroom are showing wear and tear and need to be replaced to keep the facility looking and functioning well.

OPERATING BUDGET IMPACTS:

There are no anticipated impacts to the Operating Budget.

Sidewalk Improvements - Orange & Byrne



DESCRIPTION

Acquire right-of-way as needed, design, and construct new sidewalks.

Budgeted Amount: \$3,888,000 Location: Orange & Byrne

Requesting Dept.: Public Works

PROJECT JUSTIFICATION

The Monta Vista neighborhood was annexed to the City without having standard right-of-way improvements, including sidewalks. Adding sidewalks to the neighborhood will improve pedestrian safety.

OPERATING BUDGET IMPACTS:

This project will use staff time for the management of this project. Staff time is included in the department's FY 2018-19 Operating Budget.

Stevens Creek Blvd. and Bandley Dr. Signal Upgrades (Dev. Funded)



DESCRIPTION

Design and construct upgrades to the traffic signal at Bandley Dr. and Stevens Creek Blvd. Improvements include new conduit, wiring, traffic signal boxes, and two new signal heads.

Budgeted Amount: \$150,000 Location: Stevens Creek Blvd. at

Bandley

Requesting Dept.: Public Works

PROJECT JUSTIFICATION

This project will significantly enhance pedestrian safety and pedestrian connectivity across Stevens Creek Blvd within the Crossroads district by reducing pedestrian-vehicle conflicts. Vehicle safety will also be increased for vehicles exiting the Crossroads driveway and Bandley Drive.

OPERATING BUDGET IMPACTS:

This traffic signal is currently maintained and operated by City staff, no net increase to the operating budget is envisioned as a result of this project.

Stevens Creek Corridor Park Chain Master Plan – McClellan to Stevens Creek Blvd.



DESCRIPTION

Study the various uses of public lands along Stevens Creek for optimal public use and operation. Properties to be included are McClellan Ranch Preserve, McClellan Ranch West, Blackberry Farm, Blackberry Farm Golf Course, Nathan Hall Tank House, and the Stocklmeir site. Reconcile the various plans for the different City properties into a comprehensive plan to inform future development and operations.

Budgeted Amount: \$610,000 Location: Stevens Creek Corridor

Requesting Dept.: Rec. and Comm. Services

PROJECT JUSTIFICATION

The Plan was previously funded and a preferred alternative presented to City Council in April of 2016. The preferred alternative was not adopted with council seeking sufficient progress on the Parks & Recreation Master Plan first. The Parks and Recreation Master Plan is expected to be completed in late 2018 at which time the Corridor master plan will be revisited.

OPERATING BUDGET IMPACTS:

This project uses staff tome for the management of this Master Plan. The staff time for this project is included in the department's FY 2018-19 Operating Budget.

Street Light Installation – Randy Ln. & Larry Wy.



DESCRIPTION

Design and install street light installations to fill gaps in street light coverage.

Budgeted Amount: \$367,000 Location: Randy Ln. & Larry Wy.

Requesting Dept.: Public Works

PROJECT JUSTIFICATION

Larry Way and Randy Lane both have gaps in street light coverage that exceed the City's street light spacing policy. Both streets have been designated semi-rural, which has resulted in a waiver of sidewalk installation, causing pedestrians to walk in the street. Additionally, Lawson Middle School is located immediately south of these streets with the associated student pedestrianism. Residents have requested additional lighting along these streets, and Public Works Staff finds that the additional lighting is warranted. This project will fill gaps in street light coverage along these streets in order to enhance safety.

OPERATING BUDGET IMPACTS:

This project will use staff time for the management of this project. Additional annual energy costs will be extremely minor. Both of these costs are included in the department's FY 2018-19 Operating Budget.

Street Light Replacement – Citywide (Labor Only)



DESCRIPTION

Replace existing street lights in 55 locations throughout the City. This project will provide the labor to install and coordination with the utility companies to complete the replacement. The City will furnish the new poles.

Budgeted Amount: \$200,000 Location: Various

Requesting Dept.: Public Works

PROJECT JUSTIFICATION

The City has purchased new street light poles to replace the existing fluted poles that no longer meet the City standard. City staff have already replaced 20 streetlights these remaining 55 locations have conflicts with overhead utilities and require expertise beyond in-house capabilities. This project will provide a mechanism to install the remaining poles.

OPERATING BUDGET IMPACTS:

This project will require City maintenance staff time to coordinate with the contractor and inspect the work. Staff time for this project is included in the FY 2018-19 operating budget.

Category 4 – Projects with External Funding

Solar Electric Vehicle Chargers



DESCRIPTION Installation of 6 solar powered electric vehicle chargers at Sports Center.

Estimated Project Cost: \$165,000 Location: Sports Center

Funding: Grant: \$100,000, Capital Improvement Fund

Requesting Dept.: Public Works

PROJECT JUSTIFICATION

The number of electric vehicles, community adoption rates for electric vehicles are steadily increasing. Additionally, City Staff are also purchasing electric vehicles to get to work within the City, and many staff need to charge once they get here. The need for infrastructure that meets this need, is that we need more electric vehicle charging stations at our public facilities. This project will also provide solar electricity to charge the EV chargers, so demand will not be diverted from the needs our buildings. Also, when vehicles are not charging, the solar electricity will feed back to the building helping to reduce load and demand charges during the day. This project is grant eligible. The minimum eligible amount from Silicon Valley Clean Energy (SVCE) Innovation grant is \$100,000.

OPERATING BUDGET IMPACTS:

There are no anticipated impacts to the Operating Budget

Other Unfunded Projects

Aquatics Facility



DESCRIPTION

Design and construct a facility that would provide year-round swimming, designed for recreation and instructional swimming, aquatic exercise, lap swimming and pool events.

This is a program level estimate only, actual costs will be determined upon completion of conceptual design.

Estimated Project Cost: \$50,000,000 Location: TBD

Funding: Capital Improvement, General Obligation Bond

Requesting Dept.: Parks & Rec.

PROJECT JUSTIFICATION

The City Council reviewed the Cupertino Parks and Recreation System Master Plan in April, 2019. The master plan included recommendations for the adding of new major facilities to meet community needs at existing park, and a year-round aquatic facility was one of the major new facilities identified. One of the goals was to provide a year-round swimming facility, designed for recreation and instructional swimming, aquatic exercise, lap swimming and pool events. Potential sites identified were: Memorial Park, Creekside Park, Jollyman Park, Wilson Park, new site or Public-private partnership.

OPERATING BUDGET IMPACTS:

The exact impacts to the Operating Budget cannot be determined at this time, the impacts will be dependent on the facility installed but are anticipated to be a significant annual cost

Blackberry Farm Golf Course Renovation



DESCRIPTION

Initiate preliminary design effort to completely reconfigure and rebuild the existing golf course per the recommendations made by the National Golf Foundation, Inc. in their report dated December 2015. At a minimum, replace the existing irrigation system with a modern, water-efficient system and repair the two existing ponds. Pursue reactivating the existing well at Blackberry Farm.

Estimated Project Cost: \$ 1,450,000 Location: BB Farm Golf Course

Funding: Capital Improvement

Requesting Dept.: Parks & Rec.

PROJECT JUSTIFICATION

The current irrigation system, installed in the 1960s, is functionally outdated and failing due to age, which results in an excessive use of water and labor to maintain the system. The increasing retail cost of water exacerbates the operational inefficiency. Existing ponds no longer hold water.

OPERATING BUDGET IMPACTS:

Blackberry Farm - Play Area Improvements



DESCRIPTION

Remove existing tan bark and replace with new resilient surfacing and install 3 par course type exercise stations.

Estimated Project Cost: \$250,000 Location: Blackberry Farm

Funding: Capital Improvement

Requesting Dept.: Parks & Rec.

PROJECT JUSTIFICATION

The Captain Stevens play area could be enhanced by adding a more reliable and stable resilient play surface beneath the play equipment and by adding exercise stations adjacent to the play area that would provide for a multi-generational activity.

OPERATING BUDGET IMPACTS:

This project is not expected to impact Operating expenses.

Blackberry Farm - Splash Pad



DESCRIPTION

Design and construct a splash pad of approximately 2000 square feet.

Estimated Project Cost: \$690,000 Location: Blackberry Farm

Funding: Capital Improvement

Requesting Dept.: Parks & Rec.

PROJECT JUSTIFICATION

Blackberry Farm currently provides aquatic amenities for children and adults, but doesn't have an element to serve very young children and toddlers. Adding an element that will serve the youngest family members will enhance the attraction of the facility for families with children of various ages.

OPERATING BUDGET IMPACTS:

This project is expected to have a moderate impact Operating expenses.

Bubb Road Improvements



DESCRIPTION

Installation of protected bike lanes, sidewalks, a new crosswalk with a pedestrian refuge median island and pedestrian activated flashing beacons and revised lane striping.

Estimated Project Cost: \$1,980,000 Location: Bubb Road

Funding: Apple Donation \$1,980,000 Requesting Dept.: Public Works


PROJECT JUSTIFICATION

Apple has offered the City funds to complete these pedestrian and bicycle improvements in order to enhance safety along the section of Bubb Road, between the UPRR Railroad Tracks and Stevens Creek Blvd. Improvements to this section of Bubb Road are included in the Bicycle Transportation Plan.

OPERATING BUDGET IMPACTS:

It is anticipated that separated bike lanes will require additional maintenance to sweep bike lanes clean of debris. This cost will be in addition to normal street sweeping operations and will be included in FY 2020-21 Operating budget.

Carmen Road Pedestrian/Bike Bridge Design & Construction



DESCRIPTION

Design and Construct a pedestrian bridge across Stevens Creek Blvd. for bicycles and pedestrians at Carmen Rd. as identified in the feasibility study.

Estimated Project Cost: \$3,100,000 Location: Carmen Rd. at Stevens

Creek Blvd

Funding: Capital Improvement

Requesting Dept.: Public Works

PROJECT JUSTIFICATION

Currently there is no access across Stevens Creek Boulevard for bicycles and pedestrians at Carmen Road. Staff is working on the feasibility study which will identify and evaluate various concepts to create safe access for non-vehicular traffic. Once the feasibility study is completed and City Council has accepted it this project will complete the final design and construction.

OPERATING BUDGET IMPACTS:

Impacts to the Operating Budget cannot be determined at this time, the impacts will be dependent on the facility installed.

Citywide Building Condition Assessment Implementation Phase 3



DESCRIPTION

Implement recommendations at the Quinlan Community Center, Sports Center, Senior Center, Monta Vista Recreation Center, Blackberry Farm McClellan Ranch and Service Center (Welding shops) identified as a priority in the Comprehensive Facility Condition and Use Assessment.

Estimated Project Cost: \$1,637,209 Location: Various

Funding: Capital Improvement

Requesting Dept.: Public Works

PROJECT JUSTIFICATION

The 2017/18 Comprehensive Facility Condition and Use Assessments project includes a scope of work that will assess the condition of nearly every City owned facility. These assessments, depending on the selected buildings, may include but are not limited to:

| Health and life safety systems | Seismic evaluation |
|--|-----------------------|
| Mechanical, electric and plumbing evaluation | |
| Building envelope evaluation | Energy use efficiency |
| Space use efficiency | |

Based on results of the assessment facility specific project recommendations will be identified, estimated and prioritized. This project provides a mechanism to initiate those recommendations.

OPERATING BUDGET IMPACTS:

Citywide Building Condition Assessment Implementation Phase 4



DESCRIPTION

The fourth Phase of a multiphase program to implement recommendations identified in the 2017/18 Comprehensive Facility Condition and Use Assessment. Facilities included in this phase include Quinlan Community Center, Sports Center, Senior Center, Monta Vista Recreation Center, Blackberry Farm McClellan Ranch and Service Center (Welding & Mechanics shops), Memorial Park, Traffic Center and Kennedy Sports Field.

Estimated Project Cost: \$11,706,626 Location: Various

Funding: Capital Improvement

Requesting Dept.: Public Works

PROJECT JUSTIFICATION

The 2017/18 Comprehensive Facility Condition and Use Assessments project includes a scope of work that will assess the condition of nearly every City owned facility. These assessments, depending on the selected buildings, may include but are not limited to:

| Health and life safety systems | Seismic evaluation |
|--|-----------------------|
| Mechanical, electric and plumbing evaluation | ADA compliance |
| Building envelope evaluation | Energy use efficiency |
| Space use efficiency | |

Based on results of the assessment facility specific project recommendations will be identified, estimated and prioritized. This project provides a mechanism to initiate those recommendations.

OPERATING BUDGET IMPACTS:

Citywide Building Condition Assessment Implementation Phase 5



DESCRIPTION

The fifth Phase of a multiphase program to implement recommendations identified in the 2017/18 Comprehensive Facility Condition and Use Assessment. This project would fund improvements to correct building deficiencies and improvements necessary to keep City owned building functioning properly.

Estimated Project Cost: \$17,836,491 Location: Various

Funding: Capital Improvement Fund

Requesting Dept.: Public Works

PROJECT JUSTIFICATION

The 2017/18 Comprehensive Facility Condition and Use Assessments project includes a scope of work that will assess the condition of nearly every City owned facility. These assessments, depending on the selected buildings, may include but are not limited to:

| Health and life safety systems | ⊚ Seismic evaluation |
|--|-------------------------|
| Mechanical, electric and plumbing evaluation | ADA compliance |
| Building envelope evaluation | ⊚ Energy use efficiency |
| Space use efficiency | |

Based on results of the assessment facility specific project recommendations will be identified, estimated and prioritized. This project provides a mechanism to initiate those recommendations.

OPERATING BUDGET IMPACTS:

Creek Infall/Outfall Restoration



DESCRIPTION

Reconstruct existing drainage structures adjacent to 22001 Lindy Lane, 10545 Cordova Road and 21710 Regnart Road to prevent debris build-up, flooding and creek erosion during the rainy season.

Estimated Project Cost: \$480,000 (total) Location: Various

\$160,000 annually for 3 years

Funding: Capital Improvement

Requesting Dept.: Public Works

PROJECT JUSTIFICATION

The existing drainage structures at these three locations are antiquated, poorly protected from floating debris making them susceptible to debris build-up, blockages and potential flooding. This project proposes to rebuild these structure with more effective debris capture devices and improve the outfall structures to reduce erosion and improve hydraulic conditions.

OPERATING BUDGET IMPACTS:

Unanticipated blockages during storm events require immediate attention to avoid potential flooding and costly repairs. The frequency of these occurrences increases with each storm event requiring a costly response by City Staff. This project proposes to reduce the likelihood of occurrence with improved facilities.

De Anza Median Island Landscaping Phase II - Construction



DESCRIPTION

Design and construct replacement arbor, irrigation and plantings of street medians. This is the second phase of the program and covers the length of De Anza Boulevard between I-280 & Mariani Avenue.

Estimated Project Cost: \$1,546,500 Location: De Anza Blvd. between Funding: Capital Improvement HWY 280 to Mariani Ave.

Requesting Dept.: Public Works

PROJECT JUSTIFICATION

Cupertino has many mounded median islands which are difficult to irrigate efficiently. Since the installation of many of the City's planted median islands, the approach to grading, planting, and maintaining them has changed as the desire to conserve resources has increased. Over that same time, irrigation products and systems have also improved efficiency. In addition, landscape plantings need to be replaced as they age out over time. Projects to renovate the median islands will refresh the plantings and improve the efficiency in the use of water and labor to maintain the systems.

OPERATING BUDGET IMPACTS:

This project will result in reduced water usage due to drought tolerant planting and more efficient irrigation system. New planting will reduce the need to refresh plantings in the near future which will result in a maintenance savings for the next 2-3 years.

Gymnasium Complex



DESCRIPTION

Design and construct Gymnasium Complex that would provide a multi-generational gymnasium complex and recreation center to provide sports courts spaces and support other activities.

Estimated Project Cost: \$35,000,000 Location: TBD

Funding: Capital Improvement

Requesting Dept.: Parks & Rec.

PROJECT JUSTIFICATION

The City Council reviewed the Cupertino Parks and Recreation System Master Plan in April, 2019. The master plan included recommendations for the adding of new major facilities to meet community needs at existing park, and a Gymnasium Complex and Multi-Use Recreation Center was identified as one of these facilities. The Gymnasium Complex would provide a multi-generational gymnasium complex and recreation center to provide sports courts spaces and support other activities. Potential locations identified were as follows: Memorial Park, Creekside Park, Jollyman Park, Wilson Park, New site or Public-private partnership or Joint use facility.

OPERATING BUDGET IMPACTS:

Impacts to the Operating Budget cannot be determined at this time, the impacts will be dependent on the facility installed.

Healing Garden - Design and Construction



DESCRIPTION

Design and construct a tranquil, relaxing garden to promote positive outcomes, including stress reduction, are derived through both passive and active nature connection. A "therapeutic garden," is a garden where physical, occupational, horticultural, and other therapies take place. A "restorative landscape" is any landscapewild or designed, large or small-that facilitates human health and well-being.

Estimated Project Cost: \$1,000,000 Location: TBD

Funding: Capital Improvement

Requesting Dept.: Parks & Rec.

PROJECT JUSTIFICATION

This project promotes the therapeutic benefits of the garden. Access to nature promotes health through reduction in stress, depression, myopia, pain, fatigue, aggression, impulsivity, and symptoms of Attention Deficit Hyperactivity Disorder (ADHD); and improvement in immune function, bone-strength, wound healing, cognition, concentration, emotional resilience, empathy, vitality, relaxation, mood, and satisfaction.

OPERATING BUDGET IMPACTS:

Impacts to the Operating Budget cannot be determined at this time, the impacts will be dependent on the facility installed.

Jollyman Park Pathway Installation



DESCRIPTION

Design and construct a pathway around the southeastern field at Jollyman Park.

Estimated Project Cost: \$750,000 Location: Jollyman Park

Funding: Capital Improvement

Requesting Dept.: Parks & Rec.

PROJECT JUSTIFICATION

Currently many visitors to this park walk a circuit around the edges of the southeastern ballfield. Installing a paved path will provide a more stable surface for this activity, greatly increasing the paved walking circuit within the park.

OPERATING BUDGET IMPACTS:

This project is not expected to impact Operating expenses.

Junipera Serra Trail - Basic Design of All Segments



DESCRIPTION

Basic design for all segments from the Don Burnett Bicycle-Pedestrian Bridge and Vallco Parkway.

Estimated Project Cost: \$1,800,000 Location: Junipera Serra Trail

Funding: Apple Donation \$1,800,000 Requesting Dept.: Public Works

PROJECT JUSTIFICATION

The 2016 Bicycle Transportation Plan identifies improvement needed and priorities to enhance and promote safer bicycle transportation in the City. The Junipero Serra Trail is one of the trail segments that would make up "The Loop" to provide an off-street bicycle and pedestrian facility that runs parallel to the existing Junipero Serra Channel and Calabazas Creek and would provide a connection between the Don Burnett Bicycle – Pedestrian Bridge and Vallco Parkway when all the sections are completed. This project would fund the basic design of all segments from the Don Burnett Bicycle-Pedestrian Bridge to Vallco Parkway for future construction projects.

OPERATING BUDGET IMPACTS:

Anticipated a slight impacts to the Operating Budget as staff will need to provide oversight of the consultant for the design.

Junipera Serra Trail Segment #3: Wolfe Rd. to Vallco Pkwy



DESCRIPTION

Final design and construction of Segment #3 from Wolfe Rd. to Vallco Pkwy.

Rd.to Vallco Pkwy

Estimated Project Cost: \$1,800,000 Location: Junipera Serra Trail – Wolfe

Funding: Capital Improvement

Requesting Dept.: Public Works

PROJECT JUSTIFICATION

The 2016 Bicycle Transportation Plan identifies improvement needed and priorities to enhance and promote safer bicycle transportation in the City. The Junipero Serra Trail is one of the trail segments that would make up "The Loop" to provide an off-street bicycle and pedestrian facility that runs parallel to the existing Junipero Serra Channel and Calabazas Creek and would provide a connection between the Don Burnett Bicycle – Pedestrian Bridge and Vallco Parkway when all the sections are completed. Segment #3 - Wolfe Rd. to Vallco Parkway is the first phase of a multi-phase program and is considered to be the lowest cost segment to construct.

OPERATING BUDGET IMPACTS:

It is anticipated that trails will require additional maintenance however, it is anticipated that these impacts will be minimal.

Junipera Serra Trail Segment #2: De Anza Blvd to Wolfe Rd.



DESCRIPTION

Final design and construction of Segment #2 from De Anza Blvd to Wolfe Rd. including a tunnel at De Anza)

Estimated Project Cost: Design - \$2,600,000 Location: Junipera Serra Trail - Wolfe

Construction - \$22,200,000 Rd.to Vallco Pkwy

Funding: Capital Improvement Fund

Requesting Dept.: Public Works

PROJECT JUSTIFICATION

The 2016 Bicycle Transportation Plan identifies improvement needed and priorities to enhance and promote safer bicycle transportation in the City. The Junipero Serra Trail is one of the trail segments that would make up "The Loop" to provide an off-street bicycle and pedestrian facility that runs parallel to the existing Junipero Serra Channel and Calabazas Creek and would provide a connection between the Don Burnett Bicycle – Pedestrian Bridge and Vallco Parkway when all the sections are completed. Segment #2 – De Anza Blvd to Wolfe Rd. is the second phase of a multiphase program and is considered to be the highest cost segment to construct if a tunnel under De Anza Blvd is included.

OPERATING BUDGET IMPACTS:

It is anticipated that trails will require additional maintenance however, it is anticipated that these impacts will be minimal.

Junipera Serra Trail Segment #1: Don Burnett Bridge to De Anza Blvd.



DESCRIPTION

Construction of Segment #1 from Don Burnett Bridge to De Anza Blvd.

Estimated Project Cost: \$3,500,000 Location: Junipera Serra Trail – Don Funding: Capital Improvement Burnett Brdg. to De Anza Bl.

Requesting Dept.: Public Works

PROJECT JUSTIFICATION

The 2016 Bicycle Transportation Plan identifies improvement needed and priorities to enhance and promote safer bicycle transportation in the City. The Junipero Serra Trail is one of the trail segments that would make up "The Loop" to provide an off-street bicycle and pedestrian facility that runs parallel to the existing Junipero Serra Channel and Calabazas Creek and would provide a connection between the Don Burnett Bicycle – Pedestrian Bridge and Vallco Parkway when all the sections are completed. This project will construct Segment #1 from Don Burnett Bicycle-Pedestrian Bridge to De Anza Blvd.

OPERATING BUDGET IMPACTS:

Slight impacts to the Operating Budget are anticipated. Exact impacts depend on the improvements installed.

Linda Vista Park Improvements



DESCRIPTION

Location:

Identify improvements for the existing Linda Vista Park, design and construct those improvements

Linda Vista Park

Estimated Project Cost: Design - \$100,000

Construction - \$750,000

Funding: Capital Improvement Fund

Requesting Dept.: Parks & Rec.

PROJECT JUSTIFICATION

The City Council reviewed the Cupertino Parks and Recreation System Master Plan in April, 2019. The master plan included recommendations for Linda Vista Park. The master plan recommended renovating the site as a neighborhood and community hub for recreation programs, activities and sports. The short term goals were as follows: sustain existing park uses; consider adding; add a picnic shelter and group seating; provide all-weather loop path; add neighborhood-serving event infrastructure and utilities. The long term goals were as follows: consider adding diverse amenities, such as outdoor fitness equipment/parcourse or full size basketball court; consider development of other new facilities; provide inviting connection to bikeway and reconstructing the fountains. This project would construct improvements as specified in the Linda Vista Park Development Plan.

OPERATING BUDGET IMPACTS:

Impacts to the Operating Budget cannot be determined at this time, the impacts will be dependent on the facility installed.

Linda Vista Trail (Land donation if we commit to construct)



DESCRIPTION

Design and construct a bicycle pedestrian trail between Linda Vista Park and McClellan Road.

McClellan Rd to Park

Estimated Project Cost: \$2,200,000 Location: Linda Vista Park

Funding: Capital Improvement

Requesting Dept.: Public Works

PROJECT JUSTIFICATION

Creates connections envisioned within the General Plan, the Bicycle Transportation Plan, the Pedestrian Master Plan and the Stevens Creek Trail Feasibility Study. Additionally, the land is owned by a private individual who is willing to dedicate the land to the City free of charge if the project can be designed and funded by the end of 2019.

OPERATING BUDGET IMPACTS:

It is anticipated that trails will require additional maintenance however, it is anticipated that these impacts will be minimal.

Mary Avenue Protected Bikeways



DESCRIPTION

Design and construct a protected bikeway from Stevens Creek Blvd. to the Don Burnett Bicycle-Pedestrian Bridge.

Estimated Project Cost: \$165,000 Location: Mary Avenue

Funding: Apple Donation \$165,000

Requesting Dept.: Public Works

PROJECT JUSTIFICATION

The 2016 Bicycle Transportation Plan identifies improvement needed and priorities to enhance and promote safer bicycle transportation in the City. This project would fund the installation of a protected bikeway from Stevens Creek Blvd. to the Don Burnett Bicycle-Pedestrian Bridge to complete a project included in the 2016 Bicycle Transportation Plan.

OPERATING BUDGET IMPACTS:

It is anticipated that separated bike lanes will require additional maintenance to sweep bike lanes clean of debris. This cost will be in addition to normal street sweeping operations and will be included in FY 2020-21 Operating budget.

Mary Avenue Trail and Greenbelt



DESCRIPTION

Create a linear park-like greenbelt with separated bikeway and pedestrian path. Improvements include use of pervious pavement, PCB reduction by use of bioswale, infiltration

Estimated Project Cost: \$6,170,000 Location: Mary Avenue

Funding: Capital Improvement

Requesting Dept.: Public Works

PROJECT JUSTIFICATION

This project is considered a top tier, Tier One priority in the Pedestrian Transportation Plan adopted in February 2018. This would be the City's first complete or green street and would show progress toward meeting Municipal Regional Stormwater NPDES permit requirements.

OPERATING BUDGET IMPACTS:

Impacts to the Operating Budget cannot be determined at this time, the impacts will be dependent on the facility installed

McClellan Ranch - Barn Renovation



DESCRIPTION

Design and construct improvements to renovate the barn into an educational and public space.

Estimated Project Cost: \$3,250,000 Location: McClellan Ranch Preserve

Funding: Capital Improvement

Requesting Dept.: Parks & Rec.

PROJECT JUSTIFICATION

In 2012, an update to the 1993 master plan for the McClellan Ranch was completed, which lays out priorities for implementing programs and the related improvements at the park. In the FY 2013 budget, Council approved funding for the barn to be evaluated historically and structurally and for a conceptual renovation plan to be developed to meet the goals for the barn as listed in the master plan. The outcome of this project produced a conceptual renovation plan for the barn to be used for education and as an agricultural exhibit space open to the public.

OPERATING BUDGET IMPACTS:

Impacts to the Operating Budget cannot be determined at this time, the impacts will be dependent on the facility installed.

McClellan Ranch Preserve Stevens Creek Access



DESCRIPTION

Design and construct an accessible access to the creek.

Preserve

Estimated Project Cost: \$750,000 Location: McClellan Ranch

Funding: Capital Improvement

Requesting Dept.: Parks & Rec.

PROJECT JUSTIFICATION

Design and construct an accessible access to the creek along Stevens Creek in McClellan Ranch Preserve to be able to offer as a learning experience.

OPERATING BUDGET IMPACTS:

McClellan Road Bridge Replacement @ Stevens Creek



DESCRIPTION

Design and construct a replacement bridge on McClellan Rd. over Stevens Creek.

Estimated Project Cost: \$6,000,000 Location: McClellan Road at

Funding: SB 1 Eligible \$4,800,000 Stevens Creek

Capital Improvement \$1,200,000
Requesting Dept.: Public Works

PROJECT JUSTIFICATION

This bridge provides a critical east-west transportation link for Cupertino residents. Constructed in 1920 and widened in 1976, the structural capacity and seismic resiliency of this bridge is unknown. As a precautionary measure, weight restrictions have been applied to this bridge. Replacement of this bridge would provide numerous benefits including increased structural strength, seismic resiliency, potential widening and realignment and the opportunity to provide a pedestrian / bicycle crossing under McClellan Road thereby increasing overall safety at this location. This project is eligible for SB 1 funding.

OPERATING BUDGET IMPACTS:

McClellan Rd. Bike Corridor Phase 2- Stelling Rd to Torre Ave Separated Bike Lane



DESCRIPTION

Design and construct separated bike lanes on McClellan Rd. from Stelling Rd. to Torre Ave.

Estimated Project Cost: \$1,623,000 Location: DeAnza

Funding: Apple Donation \$1,000,000 at McClellan/Pacifica

Requesting Dept.: Public Works

PROJECT JUSTIFICATION

Improve traffic flow, efficiency and bicycle safety at this complex intersection.

OPERATING BUDGET IMPACTS:

There are no known additional operating budget impacts associated with this project.

McClellan Rd. Bike Corridor Phase 3-Signal Intersection Improvements @ DeAnza/Pacifica



DESCRIPTION

Improves pedestrian and bicycle safety by realigning the intersection and reconfiguring the vehicle movements. Improvements include relocating two signal mast arms and poles, related electrical, concrete and striping work, and elimination of the free right turn lanes from eastbound McClellan Road and westbound Pacifica Drive

Estimated Project Cost: \$1,500,000 Location: DeAnza

Funding: Apple Donation \$3,130,000 at McClellan/Pacifica

Requesting Dept.: Public Works

PROJECT JUSTIFICATION

Improve traffic flow, efficiency and bicycle safety at this complex intersection.

OPERATING BUDGET IMPACTS:

There are no known additional operating budget impacts associated with this project.

McClellan Rd. Bike Corridor Phase 4- Imperial to Byrne Separated Bike Lane



DESCRIPTION

Design and construct separated bike lanes on McClellan Rd. from Imperial Ave to Byrne Ave.

Estimated Project Cost: \$1,500,000 Location: McClellan Rd. – Imperial to

Funding: Apple Donation \$1,500,000 Byrne

Requesting Dept.: Public Works

PROJECT JUSTIFICATION

The 2016 Bicycle Transportation Plan identifies improvement needed and priorities to enhance and promote safer bicycle transportation in the City. This project is the last phase of a four phase program that installed separated bikeway on McClellan Road.

OPERATING BUDGET IMPACTS:

It is anticipated that separated bike lanes will require additional maintenance to sweep bike lanes clean of debris. This cost will be in addition to normal street sweeping operations and will be included in FY 2021-22 Operating budget.

Memorial Park - Tennis Court Restroom Replacement



DESCRIPTION

Design and construct a new restroom.

Estimated Project Cost: \$625,000 Location: Memorial Park

Funding: Capital Improvement

Requesting Dept.: Parks & Rec.

PROJECT JUSTIFICATION

The public restroom near the Memorial Park Tennis Courts needs upgrading for improved performance and to improve accessibility.

OPERATING BUDGET IMPACTS:

Memorial Park Phase 1 – Pond Removal



DESCRIPTION

This project will remove of the existing concrete pond and return the site to a naturalized state.

Estimated Project Cost: \$1,500,000 Location: Memorial Park

Funding: Capital Improvement

Requesting Dept.: Public Works

PROJECT JUSTIFICATION

The existing concrete liner is in poor condition with numerous cracks that resulted in significant water loss. Due to this condition and drought restrictions the City drained the ponds in 2013 and has not refilled them. Reconstruction of the ponds is not cost effective and empty ponds pose a potential safety hazard. This project would remove the ponds and prepare the site for future development as identified through the Memorial Park Master Plan.

OPERATING BUDGET IMPACTS:

A slight impact to the Operating Budget is anticipated. The exact extent of the impact will depend on the nature and extent of the naturalization improvements installed.

Memorial Park Phase 2 Improvements



DESCRIPTION

Design and construct Memorial Park Phase 2 improvement as shown in the Memorial Park Master Plan & Parking Study.

Estimated Project Cost: Design - \$350,000

Construction - \$2,500,000

Funding: Capital Improvement

Requesting Dept.: Parks & Rec.

Location: **Memorial Park**

PROJECT JUSTIFICATION

The City Council reviewed the Cupertino Parks and Recreation System Master Plan in April, 2019. The master plan included recommendations for Memorial Park. The master plan recommended enhancing the site as a community hub and multi-use civic-focused event space. In FY2018 CIP the Memorial Park Master Plan & Parking Study was funded.

OPERATING BUDGET IMPACTS:

Impacts to the Operating Budget cannot be determined at this time, the impacts will be dependent on the facility installed.

Memorial Park Phase 3 Improvements



DESCRIPTION

Location:

Construct Memorial Park Phase 3 improvement as shown in the Memorial Park Master Plan & Parking Study.

Memorial Park

Estimated Project Cost: Design - \$350,000

Construction - \$2,425,000

Funding: Capital Improvement Fund

Requesting Dept.: Parks & Rec.

PROJECT JUSTIFICATION

The City Council reviewed the Cupertino Parks and Recreation System Master Plan in April, 2019. The master plan included recommendations for Memorial Park. The master plan recommended enhancing the site as a community hub and multi-use civic-focused event space. In FY2018 CIP the Memorial Park Master Plan & Parking Study was funded.

OPERATING BUDGET IMPACTS:

Impacts to the Operating Budget cannot be determined at this time, the impacts will be dependent on the facility installed.

McClellan Ranch Preserve EEC Aquatic Habitat



DESCRIPTION

Construction of an outdoor aquatic habitat for turtles, fish and other species adjacent to the Environmental Education Center (EEC). This habitat will be used as an outdoor education center for schools visiting the EEC.

Estimated Project Cost: 175,000 Location: McClellan Ranch Preserve

Funding: Capital Improvement

Requesting Dept.: Parks & Rec.

PROJECT JUSTIFICATION

This project would create an outdoor habitat and classroom providing for a more natural environment for the turtles, fish, etc. and more space to conduct classroom sized presentations. The facility would be ADA accessible, consistent with the McClellan Ranch environment and from other animals.

OPERATING BUDGET IMPACTS:

Care and operation of the aquatic habitat will be the responsibility of existing McClellan Ranch staff and supported by part-time staff. No additional staff is required. Maintenance of the pond pumps and filters would need to cleaned and replaced periodically. Estimated annual expense is less than \$1,000 annually.

New Neighborhood Parks



DESCRIPTION

Identify sites and develop a procurement plan to meet the recommendations in the master plan. Acquire and develop new neighborhood parks in accordance with the Master Plan

Estimated Project Cost: Design - \$150,000 Location: City Wide

Land Acquisition & Construction - \$20,000,000 (\$4,000,000 annually)

Funding: Capital Improvement Fund

Requesting Dept.: Parks & Rec.

PROJECT JUSTIFICATION

The City Council reviewed the Cupertino Parks and Recreation System Master Plan in April, 2019. The master plan included recommendations for the adding of new major facilities to meet community needs at existing park, and a new acquisitions. The Master plan recommended the City look for opportunities should they arise, acquire and develop new neighborhood parks in targeted underserved areas was recommended. Potential area locations include new acquisition in north and east Cupertino, joint-use sites at schools and public-private partnerships. This project will provide a funding mechanism to identify and acquire new park/open space.

OPERATING BUDGET IMPACTS:

Impacts to the Operating Budget cannot be determined at this time, Operating impacts are anticipated to increase as additional parkland is acquired and developed.

Performing Arts Center



DESCRIPTION

Design and construct a Performing Arts Center to include a community auditorium or fine and performing arts center to house community-sale performances and support daytime art and recreation programs as well as evening programs.

Estimated Project Cost: \$77,000,000 Location: TBD

Funding: Capital Improvement

Requesting Dept.: Parks & Rec.

PROJECT JUSTIFICATION

The City Council reviewed the Cupertino Parks and Recreation System Master Plan in April, 2019. The master plan included recommendations for the adding of new major facilities to meet community needs at existing park, and a Performing & Fine Arts Center was identified as one of these facilities. The Preforming Arts Center would provide for a community auditorium or fine and performing arts center to house community-scale performances and support daytime arts and recreation programs as well as evening programs. The Master Plan identified the following potential locations: Memorial Park, Civic Center/Library Field, New Site, Public-private partnership or other/repurpose building or a joint use facility.

OPERATING BUDGET IMPACTS:

Impacts to the Operating Budget cannot be determined at this time, the impacts will be dependent on the facility installed and the operating model selected (ie City operated or 3rd party vendor)

Portal Park Improvements



DESCRIPTION

Design and construct improvements identified in the Portal Park Development Plan.

Estimated Project Cost: Design - \$75,000 Location: Portal Park

Construction - \$750,000

Funding: Capital Improvement Fund

Requesting Dept.: Parks & Rec.

PROJECT JUSTIFICATION

Portal Park has some facilities from the original construction in the 1960s that can no longer be used as intended. Areas of the park are underutilized for this reason. A process to obtain community input and consensus will inform future plans to renovate portions of the park.

Once identified the improvements will be designed and constructed through an additional appropriation.

OPERATING BUDGET IMPACTS:

Impacts to the Operating Budget cannot be determined at this time, the impacts will be dependent on the facility installed.

Quinlan Front Office Upgrades



DESCRIPTION

Design and construct improvement to the front office to accommodate operational changes and provide better customer service.

Estimated Project Cost: \$700,000 Location: City Wide

Funding: Capital Improvement

Requesting Dept.: Parks & Rec.

PROJECT JUSTIFICATION

The new registration system comes with improvements that create a need for staff to be sitting at the customer counter. PCI compliance has created a need for more storage in the office.

Project would include a complete reconfiguration of the front office to allow for better customer service and new program needs.

OPERATING BUDGET IMPACTS:

Quinlan HVAC Upgrades



DESCRIPTION

Design and construct a multi-zone HVAC system upgrade.

Estimated Project Cost: \$1,000,000 Location: City Wide

Funding: Capital Improvement

Requesting Dept.: Parks & Rec.

PROJECT JUSTIFICATION

The HVAC system at Quinlan is original with the building in 1990. Temperature does not stay regulated throughout the building. The temperature does not stay regulated day to day. Public Works has looked at the unit and the temperature issues over and over to no avail. Building temperatures are either too cool or too warm, are not consistent within a single conditioned area, and are not efficient.

OPERATING BUDGET IMPACTS:

As older equipment is replaced with energy efficient equipment and as building systems are upgraded significant savings are expected in both maintenance and energy costs.

Recreation Facilities Monument Signs



DESCRIPTION

Design and construct new monument signs with lighting at the following locations:

McClellan Ranch Preserve

McClellan Ranch West

Estimated Project Cost: \$200,000 Location: Various

Funding: Capital Improvement

Requesting Dept.: Parks & Rec.

PROJECT JUSTIFICATION

The McClellan Ranch Preserve and Stevens Creek Corridor Signage Program was approved by Council in December 2014. The Signage Program prescribes a standardized and consistent look and feel for all signage along Stevens Creek.

The Signage Program provides a signage convention that can be applied to other recreation facilities in the city. The existing monument signs at several city facilities are outdated, worn, and in need of repair. This project will install new monument signs at McClellan Ranch Preserve and McClellan Ranch West.

OPERATING BUDGET IMPACTS:

Regnart Creek Trail



DESCRIPTION

Design and construct a bicycle – pedestrian trail along Regnart Creek from Pacifica to E. Estates.

Estimated Project Cost: \$2,100,000 Location: Regnart Creek Trail - Funding: Capital Improvement Pacifica to E. Estates

Requesting Dept.: Public Works

PROJECT JUSTIFICATION

The 2016 Bicycle Transportation Plan identifies improvements and priorities needed to enhance and promote safer bicycle transportation in the City. The Regnart Creek Trail was identified as a priority in that plan. The Regnart Creek Trail Feasibility Study was completed and approved by City Council in August 2018, at that time additional funding was authorized to design the trail. This project would complete the process by implementing the design and constructing the trail.

OPERATING BUDGET IMPACTS:

It is anticipated that trails will require additional maintenance however, it is anticipated that these impacts will be minimal.

Regnart Road Improvements Phase 3: Sta 23+35 to 23+50 (Culvert/Outfall Replacement)



DESCRIPTION

Phase 3 will replace a culvert/outfall to stabilize the road slope to the creek from Sta 23+35 to 23+50.

Estimated Project Cost: \$925,000 Location: Regnart Road

Funding: Capital Improvement

Requesting Dept.: Public Works

PROJECT JUSTIFICATION

This project continues the stabilization efforts along Regnart Road and compliments the 2017 Outfall Repair and Slope Stabilization project and the Retaining wall project. The 2017 Regnart Road Slope Stability Study identified several areas along Regnart Road that exhibit poor drainage characteristics, slope stability concerns that require partial road reconstruction in order to avoid costly road or slope failures and lengthy road closures. Proposed improvements include additional drainage structures, regrading/repaving the road to drain towards the creek, slope stabilization and erosion control measures and retaining walls. This is Phase 3 of a 6-phase program.

OPERATING BUDGET IMPACTS:

Regnart Road Improvements Phase 4: Sta 7+15 to 7+40 (Retaining Wall)



DESCRIPTION

Phase 4 will construct a retaining wall to stabilize the road slope to the creek from Sta 7+15 to 7+40 (approx. 25LF).

Estimated Project Cost: \$700,000 Location: Regnart Road

Funding: Capital Improvement

Requesting Dept.: Public Works

PROJECT JUSTIFICATION

This project continues the stabilization efforts along Regnart Road and compliments the 2017 Outfall Repair and Slope Stabilization project and the Retaining wall project. The 2017 Regnart Road Slope Stability Study identified several areas along Regnart Road that exhibit poor drainage characteristics, slope stability concerns that require partial road reconstruction in order to avoid costly road or slope failures and lengthy road closures. Proposed improvements include additional drainage structures, regrading/repaving the road to drain towards the creek, slope stabilization and erosion control measures and retaining walls. This is Phase 4 of a 6-phase program.

OPERATING BUDGET IMPACTS:

Regnart Road Improvements Phase 5: Sta 38+95 to 39+40 (Retaining Wall)



DESCRIPTION

Phase 5 will construct a retaining wall to stabilize the road slope to the creek from Sta 38+95 to 39+40 (approx. 45LF).

Estimated Project Cost: \$825,000 Location: Regnart Road

Funding: Capital Improvement

Requesting Dept.: Public Works

PROJECT JUSTIFICATION

This project continues the stabilization efforts along Regnart Road and compliments the 2017 Outfall Repair and Slope Stabilization project and the Retaining wall project. The 2017 Regnart Road Slope Stability Study identified several areas along Regnart Road that exhibit poor drainage characteristics, slope stability concerns that require partial road reconstruction in order to avoid costly road or slope failures and lengthy road closures. Proposed improvements include additional drainage structures, regrading/repaving the road to drain towards the creek, slope stabilization and erosion control measures and retaining walls. This is Phase 5 of a 6 phase program.

OPERATING BUDGET IMPACTS:

Regnart Road Improvements Phase 6: Various Locations (Uphill Side Retaining Wall)



DESCRIPTION

Phase 6 will construct a retaining wall to stabilize the road on the uphill side of the road.

Estimated Project Cost: \$250,000 Location: Regnart Road

Funding: Capital Improvement

Requesting Dept.: Public Works

PROJECT JUSTIFICATION

This project continues the stabilization efforts along Regnart Road and compliments the 2017 Outfall Repair and Slope Stabilization project and the Retaining wall project. The 2017 Regnart Road Slope Stability Study identified several areas along Regnart Road that exhibit poor drainage characteristics, slope stability concerns that require partial road reconstruction in order to avoid costly road or slope failures and lengthy road closures. Proposed improvements include additional drainage structures, regrading/repaving the road to drain towards the creek, slope stabilization and erosion control measures and retaining walls. This is anticipated to be the final phase of the improvement program for Regnart Road.

OPERATING BUDGET IMPACTS:

Retaining Wall Repair - Cordova Road



DESCRIPTION

Design and construct a project to replace the existing wood planks in the existing wall.

Location: **Estimated Project Cost:** \$350,000 West side of Cordova Road, north of San Juan Road

Funding: Capital Improvement

Public Works Requesting Dept.:

PROJECT JUSTIFICATION

There is an existing wall along Cordova Rd. that retains soil adjacent to private property. The existing retaining wall is showing signs of deferred maintenance and potential premature failure. This project will replace the wood planks (ie lagging) in the wall and extend the useful life of the wall.

OPERATING BUDGET IMPACTS:

School Walk Audit Implementation



DESCRIPTION

This project will construct infrastructure related improvements around schools that were identified as part of the comprehensive School Walk Audit study.

Estimated Project Cost: \$1,500,000 Location: Various

Funding: Apple Donation \$1,200,000 Capital Improvement \$300,000

Requesting Dept.: Public Works

PROJECT JUSTIFICATION

One of the goals of the Pedestrian Master Plan is to increase pedestrian safety around schools. The primary goal of the School Walk Audit report is to increase pedestrian and bicycle safety around schools. This project will attempt to address both goals; enhance bike and/or pedestrian safety around schools, as well as potentially facilitating student drop-off and pick-up operations to help alleviate vehicle congestion around schools.

OPERATING BUDGET IMPACTS:

Senior Center Expansion



DESCRIPTION

Design and construct an expansion to the existing Senior Center to provide additional recreation space for older adults, and both fit and frail seniors.

Estimated Project Cost: \$25,000,000 Location: Senior Center

Funding: Capital Improvement

Requesting Dept.: Parks & Rec.

PROJECT JUSTIFICATION

The City Council reviewed the Cupertino Parks and Recreation System Master Plan in April, 2019. The master plan included recommendations for expanding and/or adding of new major facilities to meet community needs at existing park, expanding services to provide space for seniors and teens was identified as one of these facilities. The master plan included space for seniors and teens, this project would provide additional recreation space for older adults, and both fit and frail seniors. The master plan considered expanding the Senior Center for increased senior population.

OPERATING BUDGET IMPACTS:

Impacts to the Operating Budget cannot be determined at this time, the impacts will be dependent on the facility installed.

Service Center - Replacement Administration Building with EOC



DESCRIPTION

Design and construction of a new administration building at the Service Center Improvements include an EOC, modest future growth of Service Center staffing and up to ten staff from City Hall.

Estimated Project Cost: \$16,000,000 Location: Service Center

Funding: Capital Improvement

Requesting Dept.: Public Works

PROJECT JUSTIFICATION

The current Service Center Administration building, built in the late 1970's, is inadequate for meeting current staffing levels. A new administration building will provide adequate, efficient office, meeting, and training space for city staff and an EOC, in a structurally compliant building. A feasibility study completed in spring 2017 provides design options and cost estimates for building a new administration/EOC building at the Service Center. The estimated all-inclusive project cost for the proposed conceptual plan is approximately \$16 million.

OPERATING BUDGET IMPACTS:

It is anticipated that Operating expenses would increase slightly. Operational expenses would increase with the increased square footage of the building but will be offset by the energy efficiency's of the new equipment. Maintenance costs are expected to be reduced as emergency repairs are replaced by preventative maintenance efforts.

Service Center Shed No. 3 Improvements



DESCRIPTION

Design and construct a replacement for the existing Shed 3 to accommodate the landscape material and organic waste storage requirements, including durable walls and canopy and comply with current stormwater pollution prevention requirements.

Estimated Project Cost: \$1,700,000 Location: Service Center

Funding: Capital Improvement

Requesting Dept.: Public Works

PROJECT JUSTIFICATION

Currently, loose landscape materials and waste are stored at the Service Center in outdoor, covered, material storage bays at Shed No. 3. As part of the City's increasing waste diversion efforts, it now collects different types of organics from its sites to recycle, including food scraps. The existing material bays need to be reconfigured to accommodate the increasing demand for separate storage bays. This project was bid in January, 2018 and proposals exceeded the available budget. This proposal will augment the existing budget and allow for a redesign of the project to a more cost effective solution.

OPERATING BUDGET IMPACTS:

This project will increase waste diversion opportunities and create efficiencies in the collection process. It is anticipated that these efficiencies will result in a net zero increase in the FY 2018-19 Operating Budget.

Sports Center HVAC Upgrades



DESCRIPTION

Replace the existing HVAC units with new, energy efficient units with increased cooling capacity.

Estimated Project Cost: \$500,000 Location: Sports Center

Funding: Capital Improvement

Requesting Dept.: Parks & Rec.

PROJECT JUSTIFICATION

The current HVAC units were installed for a customer base of 600, the current customer base is 2000. The amount of classes and fitness equipment in the building have quadrupled since the remodel in 2004. Staff have received multiple complaints from patrons due to facility temperatures that are either too cold or too hot. The current units are under capacity to meet the current demand. In addition, the existing units have reached the end of their useful life and need constant maintenance and repairs, which include calling in outside contractors to trouble shoot.

OPERATING BUDGET IMPACTS:

As older equipment is replaced with energy efficient equipment and as building systems are upgraded significant savings are expected in both maintenance and energy costs.

Stevens Creek Bank Repair - South of SCB - Design & Construction



DESCRIPTION

Prepare a conceptual design for repairs to creek banks that will protect property from further erosion and stabilize the bank, and is compatible with existing goals and requirements for the creek corridor.

Estimated Project Cost: \$1,600,000 Location: Stevens Creek South of Funding: Capital Improvement Stevens Creek Boulevard

Requesting Dept.: Rec. and Comm. Services

PROJECT JUSTIFICATION

In 2014, the City purchased a residential parcel (Blesch) on Stevens Creek Boulevard that lies between the Stocklmeir site and the Blackberry Farm Golf Course. The creek channel upstream of this parcel has been widened and restored. However this parcel, which is in the active floodway and subject to bank erosion, remains to be stabilized and restored. This parcel is targeted for improvements relating to the park and recreation purposes of the Stevens Creek Corridor. Its bank should be stabilized before such improvements move forward in order to protect the City's investment. A conceptual plan for improvement of the bank and channel will make the implementation of the project more eligible and attractive for potential grant funding.

OPERATING BUDGET IMPACTS:

Stevens Creek Trail & Bridge over UPRR (De Anza Trail)



DESCRIPTION

Acquire necessary easement, permits, and agreements, and, design and construct a vehicle/pedestrian/bicycle bridge span over the UPRR right of way, adjacent to Stevens Creek Blvd. and near the Lehigh Cement Plant.

Estimated Project Cost: \$18,000,000 Location: Stevens Creek Blvd. at UPRR

Funding: Capital Improvement

Requesting Dept.: Public Works

PROJECT JUSTIFICATION

Provide a connection with the Stevens Creek Trail system and vehicle access to the Snyder-Hammond House. This project is included in the City's adopted Bicycle Transportation Plan.

OPERATING BUDGET IMPACTS:

Stocklmeir Legacy Farm – Phase 1 Improvements



DESCRIPTION

Develop a service program and master plan for a legacy farm park, and implement an initial improvement project.

Estimated Project Cost: \$400,000 Location: Stocklmeir

Funding: Capital Improvement

Requesting Dept.: Parks & Rec.

PROJECT JUSTIFICATION

Transition the former Stocklmeir property to a public park as a "legacy farm".

OPERATING BUDGET IMPACTS:

Impacts to the Operating Budget cannot be determined at this time, the impacts will be dependent on the facility installed.

Stocklmeir House - New Sewer Lateral



DESCRIPTION

Install a new sewer lateral to connect the Stocklmeir House to the City's sanitary sewer main.

Estimated Project Cost: \$100,000 Location: Stocklmeir

Funding: Capital Improvement

Requesting Dept.: Parks & Rec.

PROJECT JUSTIFICATION

This is the first step towards renovating this house and making it suitable for future non-residential use and occupancy.

OPERATING BUDGET IMPACTS:

Storm Drain Improvements Phase 2 (Pumpkin Dr. Bubb to November)



DESCRIPTION

Design and construct storm drain improvements at high priority locations identified in the updated Storm Drain Master Plan. The goal of the improvements is to minimize the potential for localized flooding of streets and private property.

Estimated Project Cost: \$2,103,000 Location: Various locations

Funding: Storm Drain Improvement

Requesting Dept.: Public Works

PROJECT JUSTIFICATION

City Council accepted the Storm Drain Master Plan on Jan. 15, 2019. The Storm Drain Master Plan identified and prioritized storm drain improvement projects. This project will fund implementation of the initial priorities (Pumpkin Fiesta – Phase 2). Phase 2 will install new piping that would connect Bubb to Pumpkin and upsize piping under Pumpkin to the railroad. New 3-ft piping would be installed under the railroad tracks.

OPERATING BUDGET IMPACTS:

Storm Drain Improvements Phase 3 (Bubb Rd: Columbus to Monrovia St)



DESCRIPTION

Design and construct storm drain improvements at high priority locations identified in the updated Storm Drain Master Plan. The goal of the improvements is to minimize the potential for localized flooding of streets and private property.

Estimated Project Cost: \$273,000 Location: Various locations

Funding: Storm Drain Improvement

Requesting Dept.: Public Works

PROJECT JUSTIFICATION

City Council accepted the Storm Drain Master Plan on Jan. 15, 2019. The Storm Drain Master Plan identified and prioritized storm drain improvement projects. This project will fund implementation of the initial priorities (Bubb – Phase 1). Phase 1 will add a 42" pipe to connect the storm drain system under Bubb to the system under Columbus. This will eliminate flooding at the southernmost manhole on Bubb.

OPERATING BUDGET IMPACTS:

Storm Drain Improvements Phase 4 (McClellan Rd: Bubb Rd to September Dr)



DESCRIPTION

Design and construct storm drain improvements at high priority locations identified in the updated Storm Drain Master Plan. The goal of the improvements is to minimize the potential for localized flooding of streets and private property.

Estimated Project Cost: \$711,500 Location: Various locations

Funding: Storm Drain Improvement

Requesting Dept.: Public Works

PROJECT JUSTIFICATION

City Council accepted the Storm Drain Master Plan on Jan. 15, 2019. The Storm Drain Master Plan identified and prioritized storm drain improvement projects. This project will fund implementation of the initial priorities (Bubb – Phase 2). Phase 2 will upsize the northern parallel pipe under McClellan after Phase 1 is complete. It will also upsize the pipe along McClellan from Bubb to September.

OPERATING BUDGET IMPACTS:

Storm Drain Improvements Phase 5 (Bubb Rd: Monrovia St to Results Way)



DESCRIPTION

Design and construct storm drain improvements at high priority locations identified in the updated Storm Drain Master Plan. The goal of the improvements is to minimize the potential for localized flooding of streets and private property.

Estimated Project Cost: \$2,477,000 Location: Various locations

Funding: Storm Drain Improvement

Requesting Dept.: Public Works

PROJECT JUSTIFICATION

City Council accepted the Storm Drain Master Plan on Jan. 15, 2019. The Storm Drain Master Plan identified and prioritized storm drain improvement projects. This project will fund implementation of the initial priorities (Bubb – Phase 3). Phase 3 will upsize the pipes under Bubb from between 12-inch and 27-inch to 18-inch and 48-inch.

OPERATING BUDGET IMPACTS:

Wilson Park Improvements



DESCRIPTION

Location:

Identify improvements for the renovation of the east side of Wilson Park. Prepare final design and construction documents and construct improvements.

Wilson Park

Estimated Project Cost: Design - \$75,000

Construction - \$750,000

Funding: Capital Improvement Fund

Requesting Dept.: Parks & Rec.

PROJECT JUSTIFICATION

Wilson Park has sport fields on the west side of the park and the east side of the park is potentially underutilized. A process to obtain community input and consensus will assist in formulating a plan to renovate portions of the park.

OPERATING BUDGET IMPACTS:

This project is not expected to impact Operating expenses.