No.	Project Name:	Description:	Cost Estimate	Funding	Bike Plan Tier	School	Congestion Mitigation	Bike/ Ped	Schedule	Project Extents	Notes
201	6 Bicycle Transporta	tion Plan Projects									
1	Stevens Creek Blvd Class IV Bikeway	Design & construct separated bikeway	\$7.2M	Phase I funded	1	Ν	Y	Y		Stevens Creek Blvd: Wolfe Rd Foothill Blvd	VERBS grant denied ATP denied
1.a	Stevens Creek Blvd Class IV Bikeway	Construction Design	1.1M	Unfunded	1	N	Y	Y		Stevens Creek Blvd: Wolfe Rd Foothill Blvd	
1.b	Stevens Creek Blvd Class IV Bikeway	Phase I: S Tantau Ave to N Wolfe Rd	\$1.8M	Apple Funded	1	Ν	Y	Y	Construction 2019	Stevens Creek Blvd: S Tantau Ave - N Wolfe Rd	VERBS grant denied ATP grant denied
1.c	Stevens Creek Blvd Class IV Bikeway	Phase II: N. Wolfe Rd to Blaney Ave	\$400k	Unfunded	1	Ν	Y	Y		Stevens Creek Blvd: Wolfe Rd Blaney Ave	VERBS grant denied ATP grant denied
1.d	Stevens Creek Blvd Class IV Bikeway	Phase III: Blaney Ave to N De Anza Blvd	\$900K	Unfunded	1	Ν	Y	Y		Stevens Creek Blvd: De Anza Blvd to N De Anza Blvd	VERBS grant denied ATP grant denied
1.e	Stevens Creek Blvd Class IV Bikeway	Phase IV: N. De Anza Blvd to Stelling Rd	\$1.5M	Unfunded	1	Ν	Y	Y		Stevens Creek Blvd: De Anza Blvd to Stelling Rd	VERBS grant denied ATP grant denied
1.f	Stevens Creek Blvd Class IV Bikeway	Phase V: Stelling Rd to Bubb Rd	\$2.2M	Unfunded	1	Ν	Y	Y		Stevens Creek Blvd: Wolfe Rd Foothill Blvd	VERBS grant denied ATP grant denied
1.g	Stevens Creek Blvd Class IV Bikeway	Phase VI: Bubb Rd to N Foothill Blvd	\$400K	Unfunded	1	Ν	Y	Y		Stevens Creek Blvd: Wolfe Rd Foothill Blvd	VERBS grant denied ATP grant denied
2	McClellan Rd Protected Bikeway	Protected bikeway from along McClellan Rd providing safer bicycle travel to tri school area, Civic Center, etc.	\$5.2M	\$1M-\$2M additional needed	1	Y	Y	Y	Phase 1 Construction Spring 2019	McClellan Rd: Torre Ave -	VERBS grant approved \$1M (pending) Federal funds.
2a	McClellan Rd Protected Bikeway	Construction Design		Fully Funded	1	Y	Y	Y			
2b	McClellan Rd Protected Bikeway	Phase 1: Construction of protected bikeway from: Imperial Ave to Stelling Rd		Fully Funded	1	Y	Y	Y		McClellan Rd: Imperial Ave to Stelling Rd	\$1M VERBS award pending
2с	McClellan Rd Protected Bikeway	Phase II: Construction of protected bikeway from: Bryne Ave to Imperial Ave		Partially funded	1	Y	Y	Y		,	\$1M VERBS award pending
2d	McClellan Rd Protected Bikeway	Phase III: Construction of protected bikeway from: Stelling Rd to Torre Ave		Partially funded	1	Y	Y	Y		McClellan Rd: Stelling Rd to Torre Ave	\$1M VERBS award pending
3	Bicycle Blvd	Class III bike boulevards: Traffic calming & bicycle wayfind project.	\$100K	Partially funded	1	Y	Y	Y		II inda Vista - Hvanisnort Dr	funds available for any bike blvd project.
4	Historic De Anza Trail	Feasibility Study: 5 mile bike-ped trail along UPRR corridor from Saratoga to Rancho San Antonio Open Space	\$259k	Funded	1	Y	Y	Y		Synder Hammand House (Rancho San Antonio) to City of Saratoga boundary	Study underway

No.	Project Name:	Description:	Cost Estimate	Funding	Bike Plan Tier	School	Congestion Mitigation	Bike/ Ped	Schedule	Project Extents	Notes
4a	Historic De Anza Trail	Construction Design	\$1.5M	Ununded	1	Y	У	У			
4b	Historic De Anza Trail	Construction	\$10M	Unfunded	1	Y	Y	Y			
5	Bicycle Blvd	Class III bike boulevards: Traffic calming & bicycle wayfind project.	\$100k	Partially funded	1	Y	Y	Y		Portal Ave/Merritt Dr to Portal Ave/Wintergreen	
6		Prepare study on bike-ped bridge over Stevens Creek Blvd at Carmen Rd.	TBD	Funded	2	Y	Y	Υ	Study underway	Study underway	Survey open until 1/28/19
6a	Carmen Rd Ped/Bike Bridge	Construction Design	\$525K		2						
6b	Carmen Rd Ped/Bike Bridge	Construction of bike-ped bridge over Stevens Creek Blvd at Carmen Rd	\$3.5M	Study Funded	2	Y	У	Y	Study underway	Study underway	
7	Junipero Serra Trail	Feasibility Study: Off-street trail parallel to creek channel, Calabazas Creek, connecting to Mary Ave bridge	\$7.1M - \$52M	Study Funded	1	Y	Y	Y			Wide range in cost estimate from range of options for x-ings.
7a	Junipero Serra Trail	Construction Design	\$1.8M	Design Unfunded	1	Y	Y	Y			
7b	Junipero Serra Trail	Construction phase		Construction unfunded	1	Y	Y	Y			
8	Regnart Creek Trail Construction	Construction of Regnart Creek Trail	\$2M	Construction unfunded	2	Y	Y	Y	In design	Regnart Creek Channel: Pacifica Dr to E Estate Dr.	
9	Bubb Road Project	Planning/Design: Class IV bike lanes, sidewalks, pedestrian refuges, enhanced striping etc.	Unfunded	\$136,590	3	Y	Y	Y	Dependent on funding	Bubb Rd between McClellan Rd and Stevens Creek Blvd	
9a	Bubb Road Project	Construction & Contingency	Unfunded	\$1,843,965	3	Y	Y	Y	Same as above	Same as above	
10	Stevens Creek Trail & Bridge over UPRR	Bike-ped bridge study over UPRR railroad to access Rancho San Antonio Open Space	\$300k	Unfunded	3	Ν	Ν	Y		Union Pacific Railroad - Rancho San Antonio entrance	
11	li inda vista Trail	Feasibility Study: 1/3 mile ped-bike trail along eastern edge of Deep Cliff Golf	\$100k	Unfunded	3	Ν	N	Y			1-year shot clock land transfer MOU
11a	Linda Vista Trail	Construction Design	\$300k	Unfunded	3	Ν	N	Y			
11b	Linda Vista Trail	Construction	\$2M		3	N	N	Y			
12	Bicycle Wayfinding Program	Install wayfinding signage throughout Cupertino		Study Complete						Various locations Citywide	First phase of installation complete
13	Mary Ave Protected Bikeway*	New concept: two-way on street bikeway/cycletrack from Stevens Creek to Mary Ave Bike/Ped bridge.	\$165k	Unfunded	NR	Y	Y	Y		Mary Ave: Stevens Creek Blvd to Mary Ave Bike/Ped bridge	Shown as buffered bike lane in bike/ped plan. <b>Non-measure B</b> project.


No. Project Name:	Description:	Cost Estimate	Bike Plan School Tier	Congestion Mitigation	Bike/ Ped Schedule	Project Extents
	Bike Transp. Plan Tote					

\*Mary Ave Protected Bikeway is a new project that envisions linking Junipero Serra Trail w/Stevens Creek PBL. Not studied in 2016 Bike Plan. Envisioned w/plastic bollards and eventually replaced w/permanent green street project.

#### Notes

No.	Project Name:	Description:	Budgeted Amount	Cost Estimate	School	Congestion Mitigation	Bike/ Ped	Schedule	Project Extents	Notes
Wa	k/ADA Projects									
1	Sidewalk Improvements - Orange & Byrne	Acquire right-of-way as needed, design, and construct new sidewalks.	\$3,888,000		N	N	Y		Byrne Ave: McClellan Rd - Granada Ave	-
2	ADA Improvements	Ongoing program, funded anually, to improve accessibility at all public facilities throughout City.	\$620,000		Y	Ν	Y	Continual		
3	Blackberry Farm Entrance Rd Improvements - Construction (New)	Construct new entrance road to Blackberry Farm to provide better access with ADA improvements.	Unfunded w/no cost estimate				Y		Black Berry Farms entrance, Bryne Ave - Black Berry Farms	
4	McClellan Rd Sidewalk Improvements	Design & construct sidewalk improvements.	\$2,035,000		N	Ν	Y	In Phase II	McClellan Rd: Orange Ave -San Leandro Ave	
5	McClellan Rd Sidewalk Installation	Design & construct approximately 650 LF of sidewalk on the north side of McClellan between 85 and Rose Blossom.	\$430,000		N	N	Y		McClellan Rd: Rose Blossom Dr Hwy 85 Overcrossing	

Walk/ADA Projects Total: \$6,973,000



No.	Project Name:	Description:	Budgeted Amount	Cost Estimate	School	Congestion Mitigation	Bike/ Ped	Schedule	Project Extents	Notes
Othe	r Projects Indentified									
1	Community Shuttle/ Micro-Transit Pilot	Community Shuttle: connect local destinations and Sunnyvale Caltrain, either fixed-route or on- demand service	\$0	\$1.5M	Maybe	Y	N	18 month pilot	Citywide	18 month pilot project. <b>Non-</b> <b>Measure B Pro</b>
2	Stevens Creek Blvd/ Bandley Dr. Traffic Signal Upgrades	Design & construct upgrades to traffic signal at Bandley Dr. & Stevens Creek Blvd. Includes new coduit, wiring, traffic signal boxes & two new signal heads.		Design plans: \$15k	Y	Y	Y	Design underway	Project Underway	Non-Measure Project
3	Street Median Irrigation & Plant Replacement (De Anza Phase 1)	Design and construct replacement irrigation and plantings of street medians.	Funded		N	Ν	N			Non-Measure Project
4	De Anza Median Island Landscaping Phase II	Design and construct replacement arbor, irrigation and plantings in street medians.	Design funded	\$1,546,500	N	Ν	N		Phase II covers De Anza between I-280 & Mariani Avenue.	Non-Measure Project
5	De Anza Blvd/McClellan Pacifica Signal Modification	Reconfigure intersection, may include relocating signal mast arms and poles, electrical, concrete and striping work.	\$158,809	Additional funds required	Y	Y	Y		De Anza Blvd & Pacifica Dr Intersection.	Non-Measure Project

Other Projects Total: \$3,061,500

ot <b>roject</b>
e B
e B
e B
e B

No.	Recommendation:	Item	Unit	Qty	Unit Cost	Total	Project Extents	Notes	Quick
Scho	ool Walk Audit Recommendations						_		
1	Abraham Lincoln Elementary/Monta Vista High School					Total	21710 McClellan Rd		Safet Elem Schoo rapio wideni
1a	Bryne Ave @ McClellan Road: Add advance yield lines. Construct curb ramp and sidewalk in NW corner. Study sight lines and	Yield Marking (Sharks Tooth)	LF	43	\$15	\$645			
	consider additional advance warning stencils if crosswalk is	Remove Stripe/Legend	LF	18	\$25	\$450			
16	McClellan Road at Orange Ave: Add advance yield lines (may require re-striping of KEEP CLEAR stencil). Review signal length	Yield Marking (Sharks Tooth)	LF	43	\$15	\$645	Byrne Avenue at McClellan Road		
10	and consider retiming or replacing with RRFB.	Keep Clear Legend	EA	2	\$900	\$1,800			
		Remove Stripe/Legend	LF	18	\$25	\$450			
1c	Lincoln Elementary Uncontrolled Crosswalk: Review signal length and consider retiming or replacing with RRFB.	Replace Beacon with RRFB. Assume replacing beacons with RRFB. Estimate from installed Carmanah Unit.	LF	1	\$7,000		McClellan Road at Orange Avenue		
		24" High Visibility Stripe	LF	80	\$6	\$480			
1d	McClellan Road at Imperial Avenue: Implement high-viz crosswalk in the eastern leg of the intersection with Assembly B & D signage.	Yield Marking (Sharks Tooth)	LF	30	\$15	\$450			
		Assembly B & D signage.	EA	2	\$0	\$0			
	Widen sidewalk on west side Fort Baker Drive between Presidio	Sidewalk widening (additional width 5'). Assume widening between existing sidewalk and school	SF	2650	\$15	\$39,750			
1e	Drive	Retaining Wall	LF	530	\$100	\$53,000			
		Fence Relocation	LF	530	\$20	\$10,600			
		30% mark up (traffic control, mobilization, clearing and grubbing)	LS	1	\$27,825	\$27,825			
1f	Hyannisport Dr at Fort Baker Drive: Reconstruct intersection to close slip lane onto Fort Baker Drive.	Reconstruct intersection to close slip lane	LS	1	\$75,000	\$75,000	Hyannisport Drive at Fort Baker Drive		

\$211,095

#### k Summary

fety improvements @ Lincoln ementary & Monta Vista High nool, new striping, rectangular pid-flashing beacon, sidewalk ening, & hi-visibility crosswalks.


2	Sam H. Lawson Middle School					Total	10401 Vista Dr.	Safet Midd change cla
	Mariani Avenue/Infinite Loop:	Conduct traffic study	EA	1	\$50,000	\$50,000		
2a		24" Yellow High-Visibility crosswalk	LF	125	\$6	\$6		
2b	Merritt Drive/Larry Way/Vista Drive. Install in-street school crossing signs (R1-6) in the crosswalks across Merritt Drive	R1-6: In Street Crossing Signs	EA	2	\$0	\$0		
	Apple Tree Lane/Vista Drive	Keep Clear Ledgend	EA	2	\$900	\$1,800		
2c	-Install KEEP CLEAR markings in both northbound and southbound directions of the intersection -Install in-street school crossing sign in the crosswalk across Vista Drive	12" Limit Line	LF	84	\$3	\$252		
2d	Vista Drive	Sharrows	EA	8	\$450	\$3,600		
Zu	-Install Class III Bike Route signage and marking (sharrows)	Share the Road Sign	EA	8	\$0	\$0		

\$55,658

3	Sedgewick Elementary School					Total	19200 Phil Ln.		Safety ir Elem upgi sidewal
		Curb Ramp	EA	3	\$4,000	\$12,000			
	Phil Lane/Finch Ave -Shift crosswalk across Phil Lane to make x-walks perpendicular	Remove and relocate stripe crosswalk	LF	75	\$12	\$900			
	nstall ADA-compliant ramps	Remove and relocate stop bar	LF	20	\$6	\$120			
	Tilson Avenue/Tantau Avenue	Curb Ramp	EA	2	\$4,000	\$8,000		Funded by Bike Blvd Project	
3b	- Install ADA-compliant curb ramps on western corners	24" High Visibility Stripe	LF	692	\$6	\$4,152			
	-Install high-visibility crosswalks	Remove Stripe/Legend	SF	531	\$25	\$13,275		Funded by Bike	
		12" Limit Line	LF	113	\$3	\$339		Blvd Project	
		Stop Legend	EA	4	\$450	\$1,800			
30	Phil Lane Drop-Off -Widen sidewalk on Phil Lane	Sidewalk widening by 4ft for 95 LF	SF	380	\$15	\$5,700			
50	-Install Loading Zone During School Hours signs on south side of	White Curb	LF	25	\$6	\$150			
	Phil Lane between western drop-off loop driveway and Tantau	Loading Zone Sign	EA	2	\$0	\$0			
	Phil Lane/Tantau Avenue	Curb Ramp	EA	2	\$4,000	\$8,000			
3d	<ul> <li>Install ADA-compliant curb ramps</li> <li>Install detectable warning surface at either end of median refuge</li> </ul>	Detectable Warning Surface	EA	2	\$500	\$1,000			

fety improvements at Lawson ddle School, including striping nges, new ADA curb ramps, and class III bike route signage.


y improvements at Sedgewick ementary School, including pgraded ADA curb ramps, walk widening, and crosswalk adjustment.




Tantau Ave/Barnhart Ave:	Replace Beacon with RRFB. Assume replacing beacons with RRFB. Estimate from installed Carmanah Unit	EA	1	\$7,000	\$7,000		
- Replace existing beacon with Rectangular Rapid Flashing Beacon	Curb Extentions	EA	2	\$10,000	\$20,000.00		
or other LED flashing beacon. - Install curb extension at intersection corners	Sidewalk widening of 6ft for 100 ft	SF	600	\$15	\$9,000		
- Widen sidewalk on Tantau Avenue to match existing paint on	Curb and Gutter	LF	100	\$55	\$5,500		
street - Realign high-visibility crosswalk on Barnhart Avenue	30% mark up (traffic control, mobilization, clearing and grubbing)	LS	1	\$12,450	\$12,450		
	Remove Stripe/Legend	SF	172	\$25	\$4,300		
	12" Limit Line	LF	22	\$3	\$66		
	Stop Legend	EA	1	\$450	\$450		
Potentially re-work parking lot to alleviate on-street traffic.							

\$114,202

4	Hyde Middle School					Total	19325 Bollinger Rd		Safet Middle S yell exte
		Stop Warrant Study	LS	1	\$2,000	\$2,000			
4a	Shadygrove Drive/Hyde Avenue -Conduct stop sign warrant analysis for Hyde Avenue approach	Stop Sign (and Sign Support)	EA	1	\$700	\$700			
4d	-Install yellow high-visibility crosswalk on east side of intersection	Stop Legend	EA	1	\$450	\$450			
	-Trim vegetation around intersection	12" Limit Line	LF	15	\$3	\$45			
		Trim Vegetation	LS	1	\$0	\$0			
		24" Yellow High-Visibility crosswalk	LF	138	\$6	\$828			
4b	Disney Lane/Miller Avenue -Install yellow high-visibility crosswalk	Remove Stripe/Legend	SF	126	\$25	\$3,150			
	-Install yellow high-visibility crosswalk	12" Limit Line	LF	20	\$3	\$60			
		Stop Legend	EA	1	\$450	\$450			
4c	Willowgrove Lane/Hyde Avenue -Install curb extensions with ADA-compliant curb ramps on both sides of intersection	Curb Extentions	EA	2	\$15,000	\$30,000			
4d	Bollinger Road/Miller Avenue	24" Yellow High-Visibility crosswalk	LF	840	\$6	\$5,040			
4u	-Install yellow high-visibility crosswalks on all legs of intersection	Remove Stripe/Legend	SF	600	\$25	\$15,000			
		12" Limit Line	LF	160	\$3	\$480			
4e	Hyde Avenue/Bollinger Road -Trim vegetation on Bollinger Road	Trim vegetation	LS	1	\$0	\$0			
4f	Potentially rework parking lot to alleviate on-street traffic.						Private Property	CUSD request	



fety improvements at Hyde le School, including new hi-viz vellow crosswalk and curb extensions w/ADA ramps.



\$58,203

5	Garden Gate Elementary School					Total	10500 Ann Arbor Ave	Safety ir Gate Ele ramps,
	School Drop-Off: Shift, extend, & raise ped walkway through parking lot. Install ADA-compliant curb ramps at either end of walkway.							
	Greenleaf Drive School Frontage: Trim bushes along sidewalk -Unlock school access gate during drop-off/pick-up -Consider removing parking on the north side of curve -Long term: Obtain easement from school district and install detached sidewalk	Trim bushes	LS	1	\$0	0		
5c		24" yellow high-visibility crosswalk	LF	50	\$6	\$4,300		
	-Install ADA-compliant curb ramp on southwest corner of	Curb Ramps	EA	1	\$4,000			
5d	Stelling Road/Greenleaf Drive -Study pedestrian signal timing	Signal Timing	EA	1	\$10,000			
5e	Castine Avenue/Greenleaf Drive	Yield Limit (Sharks Tooth)	LF	45	\$15	\$1,175		
26	-Conduct crossing guard warrant analysis for southbound Castine	Remove Stripe/Legend	LF	20	\$25	Ş1,175		
	Ann Arbor Avenue/Greenleaf Drive -Install curb extension and ADA-compliant curb ramp at crosswalks	Curb Ramps	EA	1	\$4,000	\$4,000		
		Yield Warrant Study	LS	2	\$2,000			
		Yield Sign (and Sign Support)	EA	2	\$700			
	Ann Arbor Avenue	Yield Legend	EA	2	\$450			
	-Install yellow high-visibility crosswalks and yield markings across	Yield Limit (Sharks Tooth)	LF	50	\$6			
	Grenola	Sidewalk 5ft wide	SF	2750	\$15			
5g	Drive and Hazelbrook Drive	Curb and Gutter	LF	550	\$55	\$107,480		
	-Trim landscaping	Curb Ramps	EA	1	\$4,000			
	-Long term: Close sidewalk gaps	30% mark up (traffic control, mobilization, clearing and grubbing)	LS	1	\$24,630			
		24" Yellow High-Visibility crosswalk	LF	125	\$6			

\$116,955

\* Items 6 - 13 below are in random order.


6 Homestead High School		Total	21370 Homestead Rd
-------------------------	--	-------	-----------------------


ety improvements at Garden e Elementary including new ops, hi-visibility x-walks, and new walkway.

6a	Install ADA-compliant curb ramps. Tighten turn radii at corners. Install hi-viz x-walk.	Curb Ramp					Mackenzie Drive at Homestead Road	
		Consultant for all-red pedestrian phase-\$5,000	LS	1	\$5,000		Mary Ave at Homestead Rd.	
	Install bivity welks. Decenstruct SW/ corner to tighten turning	Reconstruct southwestern corner	LS	1	\$50,000			
	Install hi-viz x-walks. Reconstruct SW corner to tighten turning radius. Install new ramp approx. 25 feet west of intersection curb	Curb Ramp	EA	1	\$4,000			
6b	ramp. Add bike path behind bench shelter to connect to Mary Avenue Bridge path.	bicycle path to connect to Mary Avenue Bridge path. Assume (6ft wideby 100ft long)	SF	600	\$15	\$101,400		
	Reduce vehicle lane widths to 11' to convert existing bike lanes to buffered bike lane. Add flexible delineators in buffer space.	Restriping and delineator installation \$10K	LS	1	\$10,000			
		30% mark up (traffic control, mobilization, clearing and grubbing)	LS	1	\$23,400			
6c	Install high-viz x-walks at x-ings crossings. Study signal mod for bi- directional travel in driveway.						Kennewick Dr @ Homestead Road	
6d	Extend double-yellow in center turn-lane & install flexible delineators to prevent left turns from Horseshoe onto Homestead Rd. Study signal mod to allow for bi-directional travel in driveway.						Horseshoe	
6e	Make western driveway right-in, right out. Add exible delineators on Homestead Rd to block vehicles from turning left out of parking lot.						Student parking lot	
6f	Pave informal path to allow for safer bicycle access.	bicycle path. Assume (6ft wide by 15ft long)	SF	150	\$15	\$2,250	South Mary Avenue parking lot access	

\$103,650

7	L.P. Collins Elementary School						10300 N Blaney Ave	
7a	Merritt Drive/Blaney Avenue	Curb Ramps	EA	4	\$4,000	\$16,000		
7 d	-Install ADA-compliant curb ramps	24" High Visibility Stripe	LF	480	\$6	\$2,880		
	Blaney Ave/Pear Tree Lane	Curb Ramps	EA	2	\$4,000	\$8,000		
7b	<ul> <li>Install ADA-compliant curb ramps</li> <li>Install School Assembly B signage</li> </ul>	School Assembly B signage	<del>EA</del>	<del>1</del>	<del>\$0</del>	<del>\$0</del>		
	Forest Avenue/Plum Tree Lane	24" High Visibility Stripe	LF	410	\$6	\$2,460		
	-Install yellow high-visibility crosswalks on all legs of	Remove Stripe/Legend	SF	150	\$25	\$3,750		
76	intersection	12" Limit Line	LF	21	\$3	\$63		
70	-Install yield sign and yield line on Toni Court	Stop Legend	EA	1	\$450	\$450		
	-Install yield lines prior to crosswalks on Forest Avenue	Yield Marking (Sharks Tooth)	LF	42	\$15	\$630		







7d	Forest Avenue/Blaney Avenue	Reconstruct Return	LS	1	\$10,000	\$10,000		
	-Install curb extension on southwest corner							
	School Frontage							
7e	-Install green confict striping in bikes lanes					\$0		
78	-Extend detectable warning surface along drop-off					ŞU		
	area							
	Blaney Avenue/Twilight Court	24" High Visibility Stripe	LF	130	\$6	\$780		
7f	-Install yellow high-visibility crosswalk across Twilight	Remove Stripe/Legend	SF	55	\$25	\$1,375		
71	Court	12" Limit Line	LF	20	\$3	\$60		
	-Install School Assembly B signage	Stop Legend	EA	1	\$450	\$450		
	Bright Horizons Parking Lot/Portal Avenue	24" Lligh Micibility Stripp	LF	120	\$6	6720	funded by Bike	
74	-Install swing gate at "Sta Parking Only" marking area	24" High Visibility Stripe	LF	120	οÇ	\$720	Blvd	
7g	(to be closed during school hours)		65	225	éar	60.275	funded by Bike	
	-Install yellow high-visibility crosswalk at Portal	Remove Stripe/Legend	SF	335	\$25	\$8,375	Blvd	

\$55,993

8	William Faria Elementary School						10155 Barbara Ln		
88	Scofield Drive/Barbara Lane -Study feasibility of crossing guard								
81	School Drop-Off -Reconstruct driveways to city standards -Install truncated domes on either side of driveway at sidewalks -Widen sidewalk at southern end to approximately 15 feet -Remove pole at exit driveway, south side -Remove red curb at southwestern corner -Install "Vanpool Parking Only" signs at southwestern corner								
8	Pepper Tree Lane/Stelling Road -Install yellow high-visibility crosswalk across	24" High Visibility Stripe Remove Stripe/Legend	LF SF	110 73	\$6 \$25	\$660 \$1,825	\$0 \$0		
	Pepper Tree Lane	12" Limit Line	LF	18	\$3	\$54	\$0		
80	Pepper Tree Lane/Barbara Lane -Study feasibility of crossing guard -Install school assembly B signage -Install red curb from light pole to driveway	Red Curb	LF	20	\$6	\$120	\$0		
86	Shelly Drive/Bonny Drive -Install high-visibility crosswalk across Shelly Drive -Conduct yield sign warrant analysis	24" High Visibility Stripe	LF	140	\$6	\$840	\$0	85698	






9	Stevens Creek Elementary School						10300 Ainsworth Dr.	
9a	Hartman Drive/Ainsworth Drive -Encourage City of Los Altos to install a vertical centerline treatment on Ainsworth Drive -Encourage City of Los Altos to install sidewalks near intersection							
9b	Bahl Street/Ainsworth Drive -Conduct crossing guard study							
9c	Vista Knoll Boulevard/Bahl Street Install high-viz x-walk across Vista Knoll Blvd. Install ADA- compliant curb ramp. Install KEEP CLEAR marking in intersection.	24" High Visibility Stripe Curb Ramp Keep Clear legend 12" Limit Line 30% mark up (traffic control, mobilization, clearing and grubbing)	LF EA EA LF LS	60 1 2 80 1	\$6 \$4,000 \$1,000 \$3 \$1,980	\$8,580		
9d	Ainsworth Dr/Vista Knoll Blvd. -Install red curb between curb ramp and Varian Way. -Conduct stop sign warrant analysis on Vista Knoll Blvd	Red Curb	LF	80	\$3	\$240		
9e	Varian Way -Improve existing speed bump	Improve existing speed bump	EA	1	\$3,000	\$3,000		
	-Ensure vehicle gates in Varian Park parking lot are closed at all	Install No Stopping Sign	EA	2	\$0	<u> </u>		

\$11,820

10	Regnart Elementary School						1170 Yorkshire Dr.	
		Sidewalk widening by 5ft for 400LF	SF	2000	\$15			
		Curb and Gutter	LF	400	\$55			
10a		Remove full size redwood trees	EA	19	\$8,000	\$265,200		
		30% mark up (traffic control, mobilization, clearing and grubbing)	LS	1	\$61,200			
10b	Yorkshire Drive							
100	-Install concrete paths between sidewalk and gates							
		Sidewalk by 5ft for 400LF	SF	450	\$15			
		Curb and Gutter	LF	90	\$55			
10c	Regnart Road/Bubb Road -Install missing sidewalk	Yield Marking (Sharks Tooth)	LF	30	\$6	\$15,444		
	-Install yield markings on both sides of crosswalk on Bubb Road	30% mark up (traffic control, mobilization, clearing and grubbing)	LS	1	\$3,564			
10d	School Drop-Off							
100	-Repaint drop-off loop							






						6276 746	 	
10f	Belknap Drive/Yorkshire Drive -Install curb extension on southeastern corner	Curb Extentions	EA	1	\$15,000	\$15,000		
	-Install No Left Turn sign to discourage left turns into driveway	30% mark up (traffic control, mobilization, clearing and grubbing)	LS	1	\$7,062			
	-Install yield markings on both sides of crosswalk on Yorkshire Court	Yield Marking (Sharks Tooth)	LF	40	\$6			
106	-Install ADA -compliant curb ramp for high-visibility crosswalk	Curb Ramps	EA	2	\$4,000	\$30,002		
100	-Install curb extension for southern portion of driveway entrance -Install yellow high-visibility crosswalk across Yorkshire Drive	24" High-visibility crosswalk	LF	50	\$6	\$30,602		
	approximately 3 feet	Curb extension	EA	1	\$10,000			
	-Widen sidewalk on eastern side of Yorkshire Drive by	Curb and Gutter	LF	50	\$55			
	Yorkshire Drive/Yorkshire Court	Sidewalk Widening by 3ft for 50ft	SF	150	\$15			

\$326,246

11	Cupertino High School						10100 Finch Ave		
		Tighten Curb Radius	EA	2	\$7,000				
	Stevens Creek Boulevard/Finch Avenue	Curb Ramp	EA	4	\$4,000				
	-Reconfigure intersection to tighten radius on southeast corner to eliminate slip lane	24" yellow high visibility crosswalk (East Leg)	LF	285	\$6				
11a	southwestern corner of intersection	24" yellow high visibility crosswalk (south Leg)	LF	180	\$6	\$361,127		86145 Jenn	
110	<ul> <li>-Install yellow high-visibility crosswalks on east side and south side of intersection</li> </ul>	Signal Modification-Protected Bike Lane (From HMH Quote)	LS	1	\$245,000	<i>\$</i> 301,127			
	Stevens Creek Boulevard	30% mark up (traffic control, mobilization, clearing and grubbing)	LS	1	\$83,337				
11b	Finch Avenue/Sorenson Avenue and Finch Avenue/Craft Drive -Install ADA-compliant curb ramps	Curb Ramp	EA	4	\$4,000	\$16,000			
110	Southern Parking Lot -Install raised pedestrian walkways across driveways and recon gure curbs -Install painted walkway through parking lot								
11d	I-Study traffic c signal fiming to add protected left-turn phase onto 1	Signal Modification-Protected Bike Lane (From HMH Quote)	LS	1	\$100,000	\$100,000			
	FINCH AVENUE	Sidewalk widening 8 ft width for 600 LF	SF	4800	\$15				
11e	gate north of the baseball field to	30% mark up (traffic control, mobilization, clearing and grubbing)	LS	1	\$21,600	\$93,600			






		Keep Clear Legend	EA	2	\$900			
		Relocate Stop Sign	EA	1	\$700			
	Calle de Barcelona/Finch Avenue	Remove and relocate 12" limit line	LF	95	\$6			
11f	-	Stop Legend	EA	1	\$450	610 776		
111	-Install KEEP CLEAR marking in intersection 1f -Move crosswalk/stop sign closer to Finch Avenue -Install curb extensions and ADA-compliant curb ramps at	Curb Extentions	EA	2	\$7,000	\$48,776		
	crosswalk across Finch Avenue	Drainage Modifications	EA	2	\$10,000			
	crosswark across Filicit Avenue	30% mark up (traffic control,						
		mobilization, clearing and	LS	1	\$11,256			
		grubbing)						
						¢с10 гоз		

\$619,503

Eaton Elementary School						20220 Suisun Dr.	
Pacifca Drive/Whitney Way -Install speed limit sign east of Whitney Way	Install sign	EA	1	\$0	\$0		
Suisun Drive/Farallone Drive	Stop Warrant Study	LS	1	\$2,000			
-Replace school Assembly Sign with stop sign on Suisun Drive -Remove "State Law Yield to Pedestrians in	Stop Sign (and Sign Support)	EA	1	\$700	\$3,250		
Crosswalk <sup>"</sup> sign	Stop Legend	EA	1	\$450			
	Remove signs	EA	1	\$100			
Farallone Drive -Consider installing raised crosswalk	Raised Crosswalk	EA	1	\$10,000	\$10,000		
Farallone Drive Parking Lot 2d -Convert some eastern parking spaces to loading zone					\$0		
John Drive/Farallone Drive Pe -Install red curb on east side of Farallone Drive south of parking lot driveway	Red Curb	LF	70	\$3	\$210		
	Yield Legend	EA	1	\$450			
La Roda Drive/Suisun Drive 2f -Install yield sign on La Roda Drive	24" Yellow High-Visibility crosswalk	LF	73	\$6	\$975		
-Install high-visibility crosswalk on La Roda Drive	12" Limit Line	LF	29	\$3	1		
	Install Sign	EA	1	\$0			
Blaney Avenue/Suisun Drive	Curb Ramp	EA	1	\$4,000			
-Install ADA-compliant Type F curb ramp	24" High Visibility Stripe	LF	175	\$6			
2g north of driveway and south of re hydrant	Remove Stripe/Legend	SF	462	\$25	\$17,140		
-Pivot eastern end of southern crosswalk to	12" Limit Line	LF	30	\$3			
connect to new ramp	Stop Legend	EA	1	\$450			

13	John F. Kennedy Middle School		821 Bubb Rd.						
	Stop W	arrant Study	LS	1	\$2,000				





	Presido Dr/Bubb Rd. Conduct STOP sign warrant analysis on Bubb	Stop Sign (and Sign Support)	EA	2	\$700			
i ⊰a	Rd at Presidio Dr.			-	Ş700	\$4,360		
		Stop Legend	EA	2	\$450			
		12" Limit Line	LF	20	\$3			
13b	Shannon Court/Bubb Road/Hyannisport Drive -Trim overgrown tree on west side of Bubb Rd. Install yellow high- viz x-walk w/ advance stop line across Shannon Court	Trim Vegetation	LS	1	\$0	\$2,926		
		24" Yellow High-Visibility crosswalk	LF	125	\$6			
		Remove Stripe/Legend	SF	64	\$25			
		12" Limit Line	LF	42	\$3			
		Stop Legend	EA	1	\$450			
	Holly Oak Drive/Bubb Road -Install yellow high-visibility crosswalk with advance stop line across Holly Oak Drive	24" Yellow High-Visibility crosswalk	LF	138	\$6	\$2,469		
		Remove Stripe/Legend	SF	45	\$25			
		12" Limit Line	LF	22	\$3			
		Stop Legend	EA	1	\$450			
	Eastern School Drop-Off -Install Pull Forward signage at driveway entrance. Repave & widen pathway from sidewalk to school entrance to at least eight feet. Trim landscaping on Bubb Rd at driveway exit.							
13e	Pumpkin Drive/Bubb Road	24" Yellow High-Visibility crosswalk	LF	250	\$6			
	-Install yellow high-viz xwalks with advance stop	Remove Stripe/Legend	SF	44	\$25	\$3,590		
	lines	12" Limit Line	LF	30	\$3			
		Stop Legend	EA	2	\$450			

\$13,345

School Walk Audit Total:

\$1,221,863